Wildfire hazard map





Agency partners



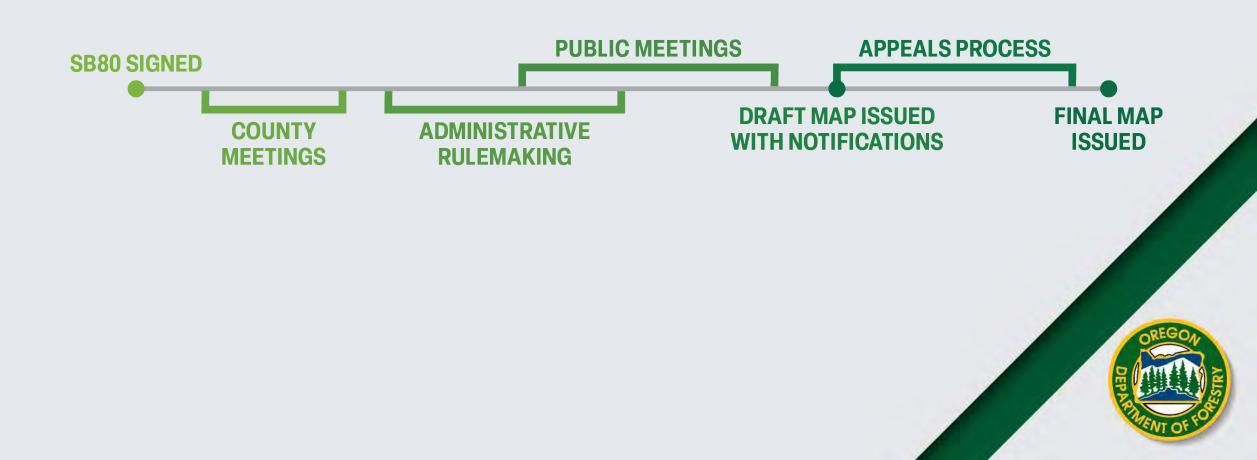
Department of Consumer and Business Services



Department of Consumer and Business Services

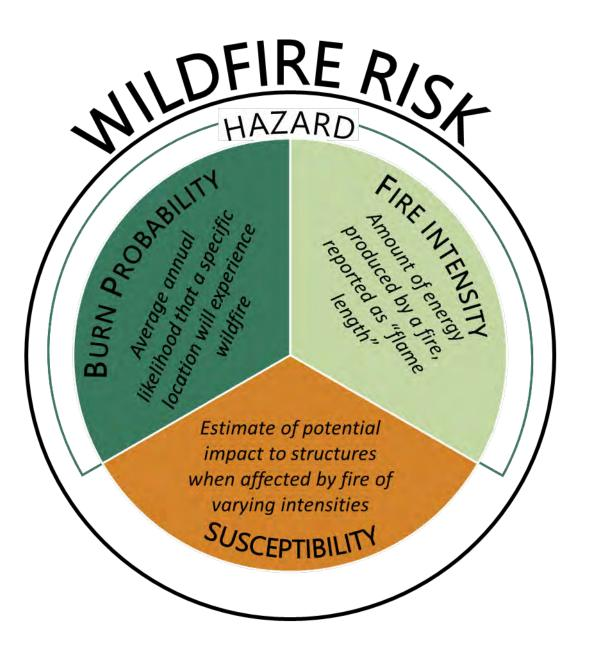


Public process for hazard map



DEVELOPMENT OF OREGON'S STATEWID WILDFIRE HAZARD M

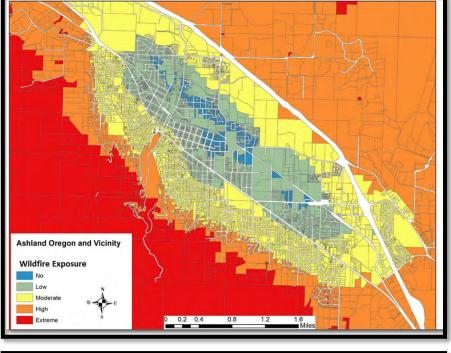


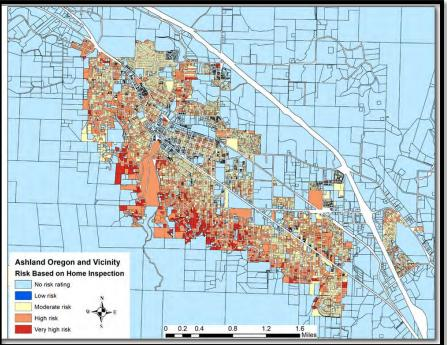


BACKGROUND

- OSU directed to account for climate, weather, topography and vegetation
- Wildfire hazard is the product of burn probability and fire intensity. It does not include susceptibility.







WHY STRUCUTRE SUSCEPTIBILITY WILL NOT BE CONSIDERED

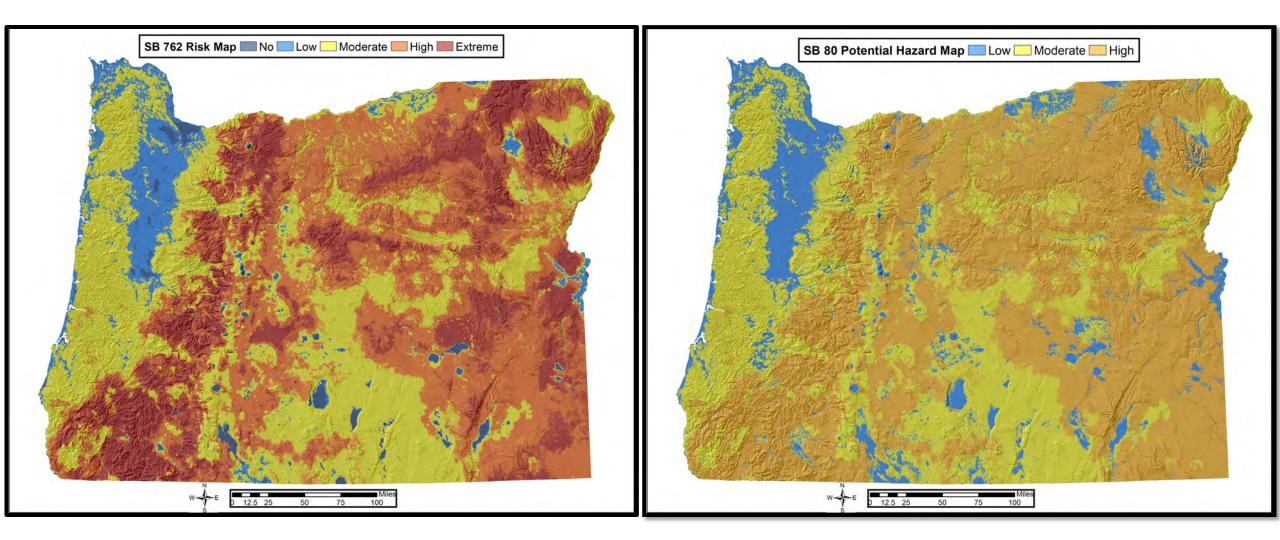
- Defensible space and fire hardening characteristics are not included in "climate, weather, topography and vegetation."
- Structure-level susceptibility alone is not sufficient to inform statewide strategy
- Structure level defensible space and fire hardening characteristics are not available statewide




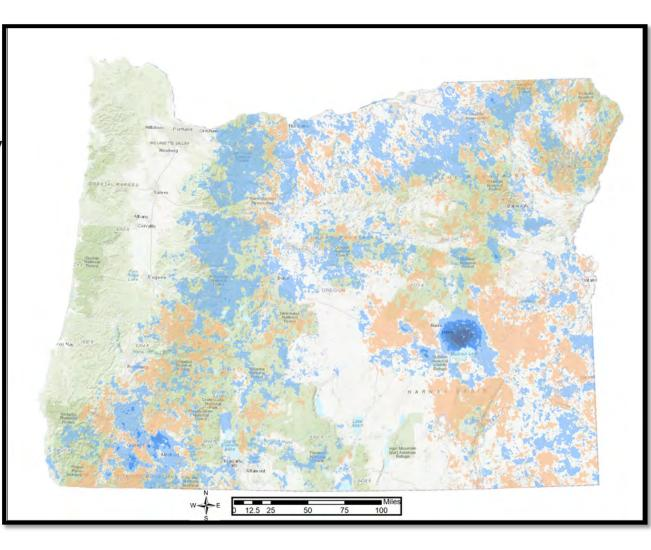


SB 762 Wildfire Risk Map

SB 80 Potential Wildfire Hazard Map



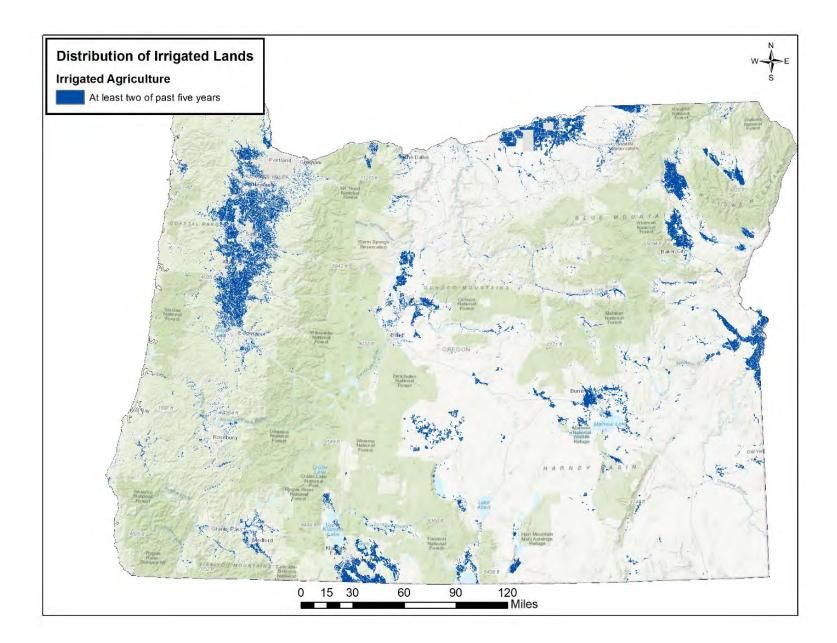




KNOWN MODIFICATIONS IN RESPONSE TO PUBLIC FEEDBACK

- Adjusted fire modeling in specific hay and pasturelands
- Adjusted fire modeling in north Cascades
- Will work with county and local planners to identify anomalies

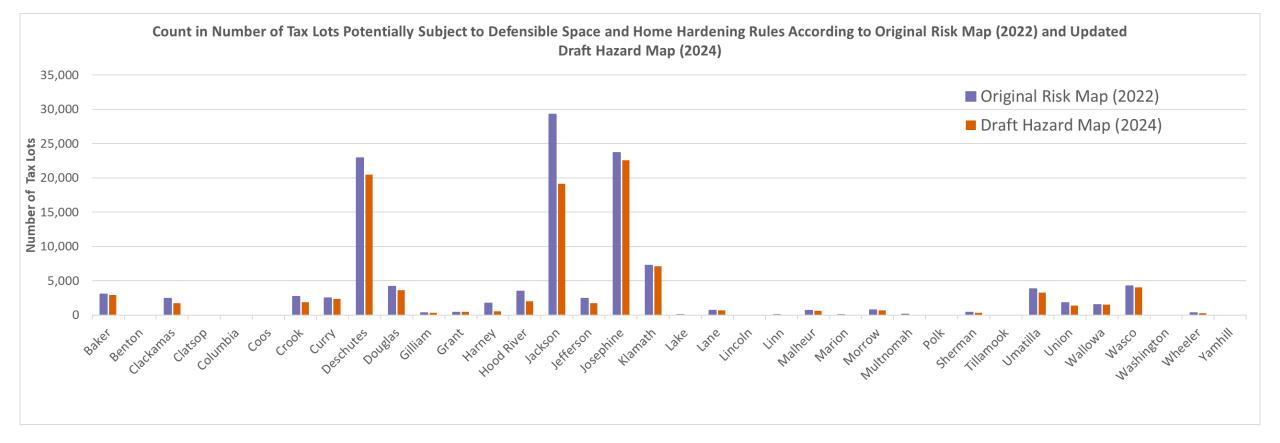




POTENTIAL MODIFICATIONS IN RESPONSE TO PUBLIC FEEDBACK

- Irrigated croplands can significantly mitigate wildfire hazard.
- Irrigation is a human modification of vegetation, akin to defensible space which is *not* considered in determination of hazard
- A Rulemaking Advisory Committee (RAC) will consider this potential rule change.









Department of Consumer and Business Services

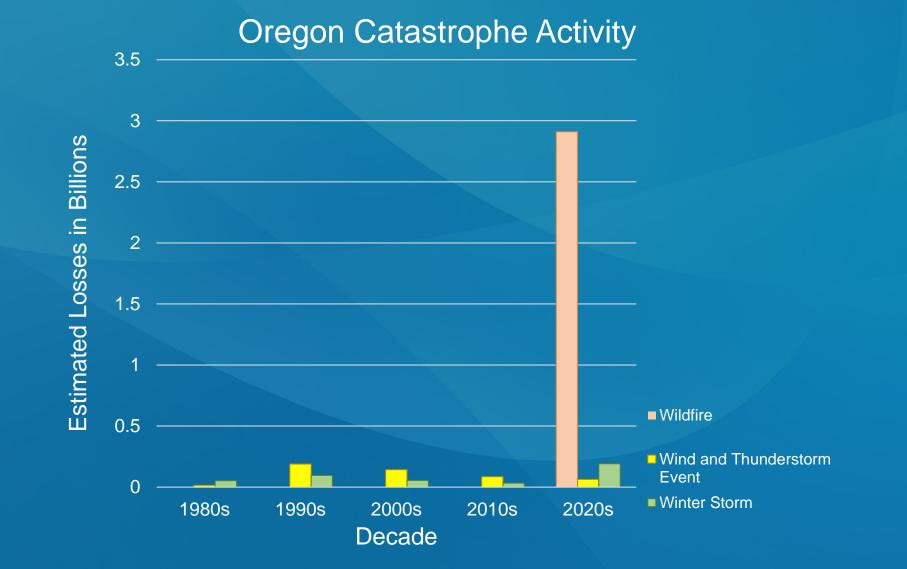
House Committee On Climate, Energy, and Environment February 28, 2024



Division of Financial Regulation

Department of Consumer and Business Services

Increased wildfire risk



SB 82: DFR's 2023 wildfire insurance response

Four main elements:

- Prohibition on using state wildfire map for insurance decisions
- Improved consumer disclosure requirements
- Underwriting and rating plans reflect how an insurer addresses or considers:
 - Defensible space
 - Home hardening
 - Community-level mitigation

• Flexibility to extend rebuild and content replacement timelines

What consumers can do

- Ask your insurance company for detailed information about decisions
- Take steps to reduce wildfire risk
- Ask your insurance company about eligible discounts and annual credit rerate
- Shop around: There are about 130 companies to choose from; be sure your agent has access to them
- Contact DFR with questions



Department of Consumer and Business Services

DFR consumer advocates 1-888-877-4894 (toll-free) dfr.insurancehelp@dcbs.oregon.gov dfr.oregon.gov

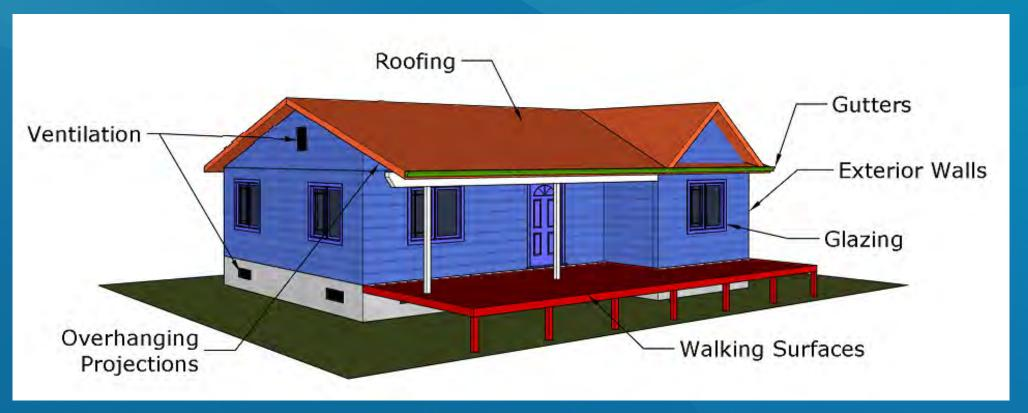
Building Codes Division – fire hardening

What?

- New construction of single family dwellings, duplexes, townhomes, and accessory structures
- Replacement of exterior elements on existing homes (<u>not retroactive</u>)

Where?

• High hazard zones within the wildland urban interface





Department of Consumer and Business Services

Alana Cox Administrator Alana.Cox@DCBS.Oregon.gov

Eric McMullen Senior building code specialist Eric.T.McMullen@DCBS.Oregon.gov



DEFENSIBLE SPACE CODE & PROGRAM

- Drafted Defensible Space Code language
- Developed the Defensible Space Assessment Tool
- Offer free defensible space assessments
- New defensible space resource website: <u>oregondefensiblespace.org</u>





be 10 feet from other trees.

