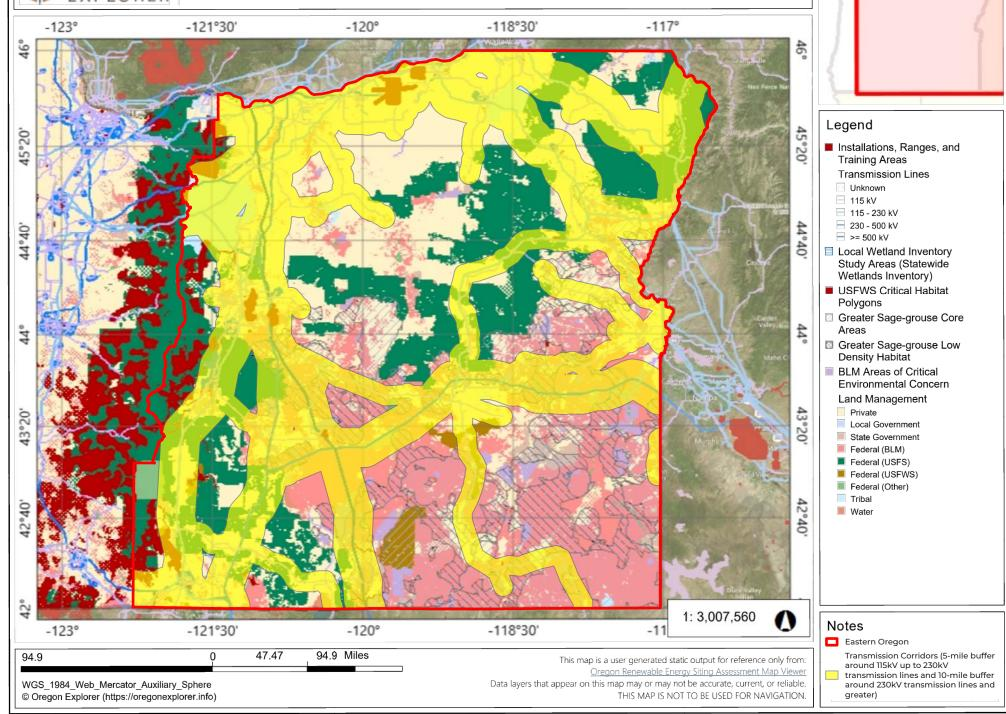


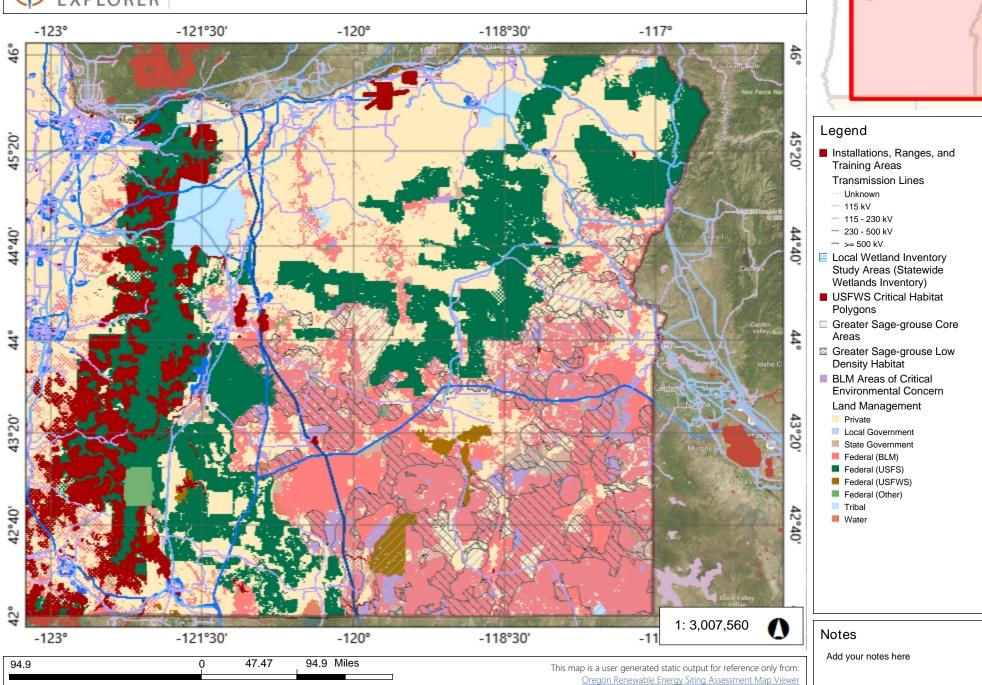
Solar Siting Considerations Base Map





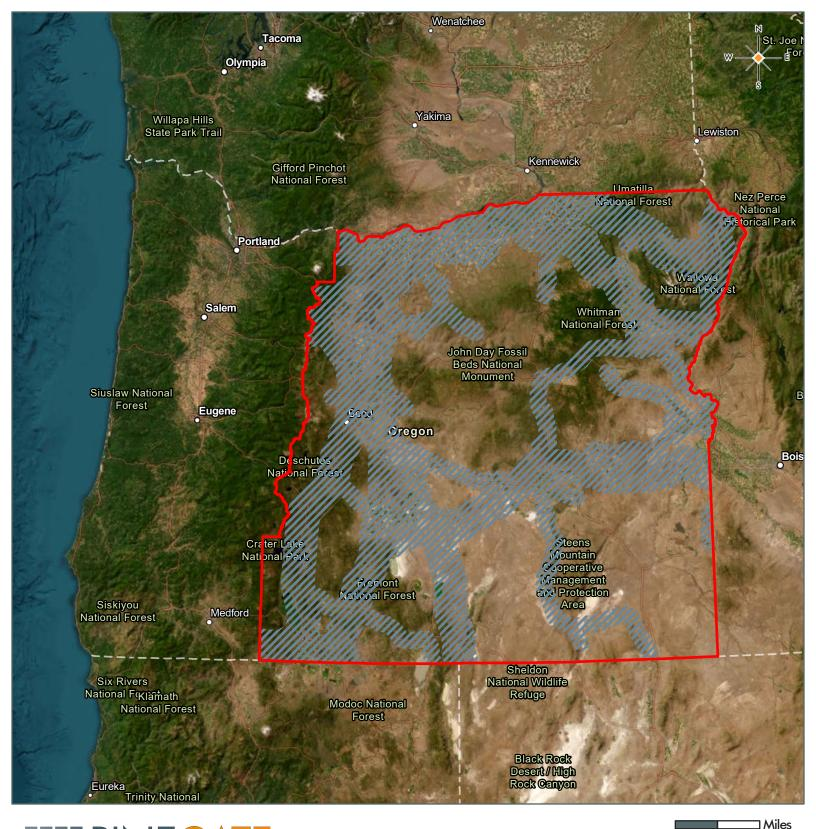
WGS_1984_Web_Mercator_Auxiliary_Sphere © Oregon Explorer (https://oregonexplorer.info)

Solar Siting Considerations Base Map



Data layers that appear on this map may or may not be accurate, current, or reliable.

THIS MAP IS NOT TO BE USED FOR NAVIGATION.





ITLE

Eastern Oregon Map -Transmission Corridors

CREATED BY

NVS on 03/21/2023

LAYER CREDITS

Basemap: Earthstar Geographics, County of Crook, Oregon State Parks, Esri, HERE, Garmin, FAO, NOAA, USGS, Bureau of Land Management, EPA, NPS Layers: Transmission data was acquired from EIA

LEGEND



Transmission Corridors (5-mile buffer around 115kV up to 230kV transmission lines and 10-mile buffer around 230kV transmission lines and greater)

25

50