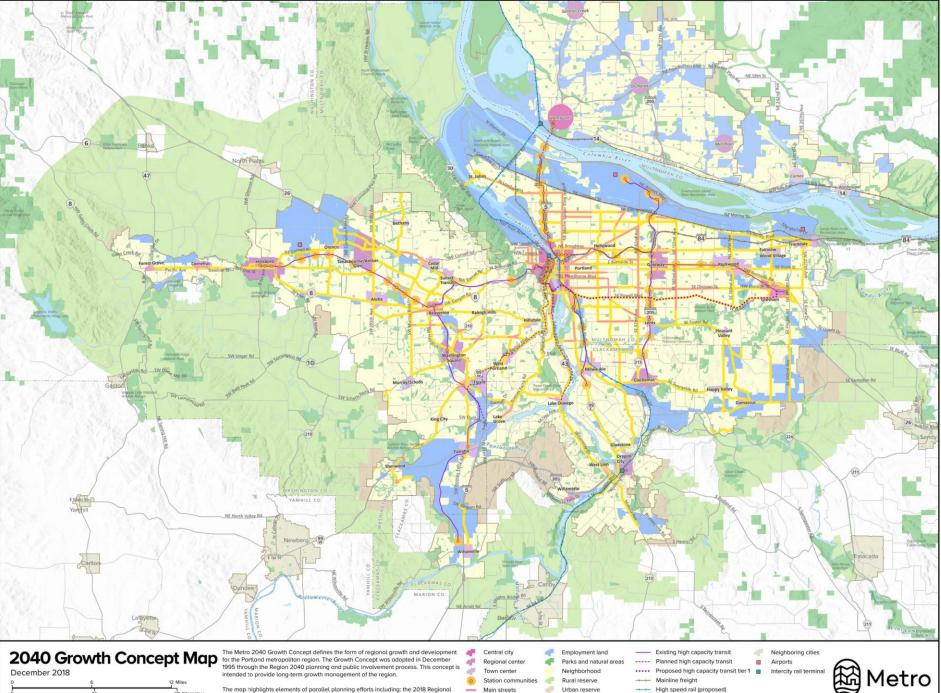


Metro Regional UGB Exchange

Oregon House Committee on Emergency Management, General Government, and Veterans

May 30, 2023



10 20 Kilometers adjust databases on Methol GC. Over west taken in the contained thin may indigited databases on Methol GC. Over west taken in the contained thin may indigited databases on Methol GC. Over west taken in the contained thin may indigited databases on Methol GC. Over west taken in the contained thin may indigited databases on Methol GC. Over west taken in the contained thin may indigited databases on Methol GC. Over west taken in the contained thin may indigited databases on Methol GC. Over west taken in the contained thin may indigited databases on Methol GC. Over west taken in the contained thin may indigited databases on Methol GC. Over west taken in the contained thin may indigited databases on Methol GC. Over west taken in the contained thin may committee on the contained taken in the contained taken in the contained taken in the committee on the contained taken in the contained taken in the contained taken in the committee on the contained taken in the contained taken in the committee on the contained taken in the contained taken in the committee on the contained taken in the contained taken in the contained taken in the committee on the contained taken in t

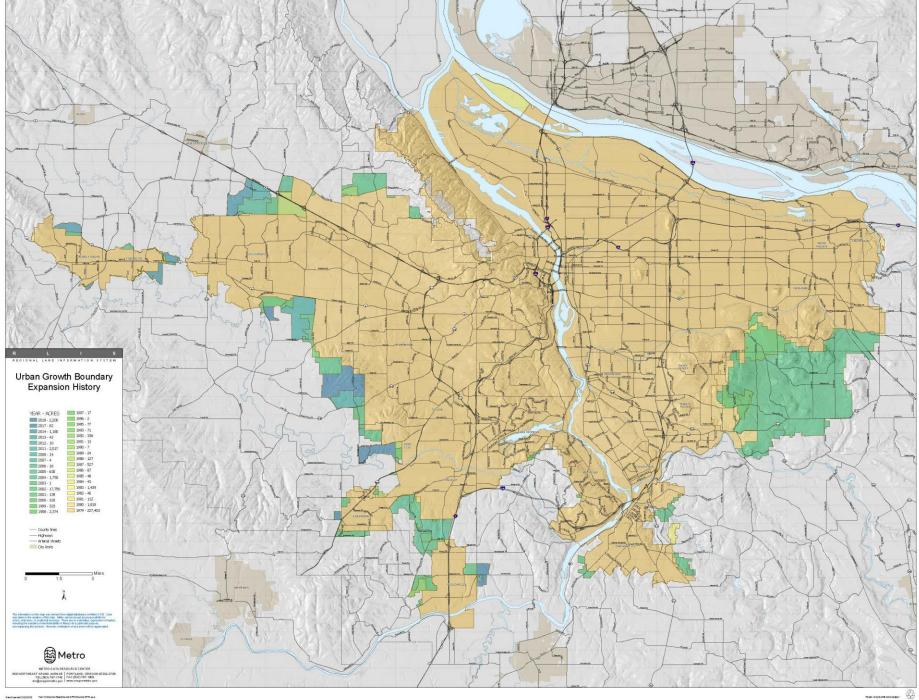
mplied, including the

Main streets
Wrban reserve
High speed rail (prop
Corridors
Wrban growth boundaries
---- County boundaries

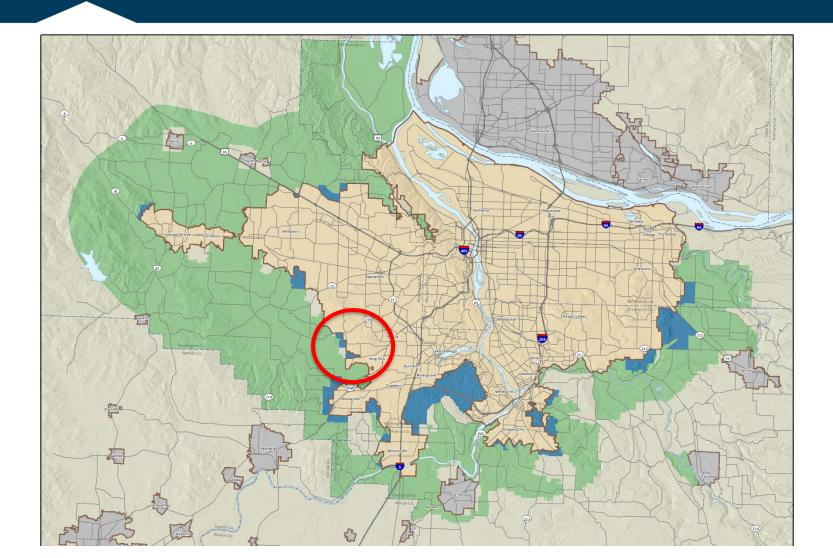
For more information on these initiatives, visit http://www.oregonmetro.gov/2040

Metro has a continued focus on land readiness for housing and job growth





City of Tigard demonstrated readiness for a proposed UGB addition



Process for identifying exchange candidates

1. Mapping exercise

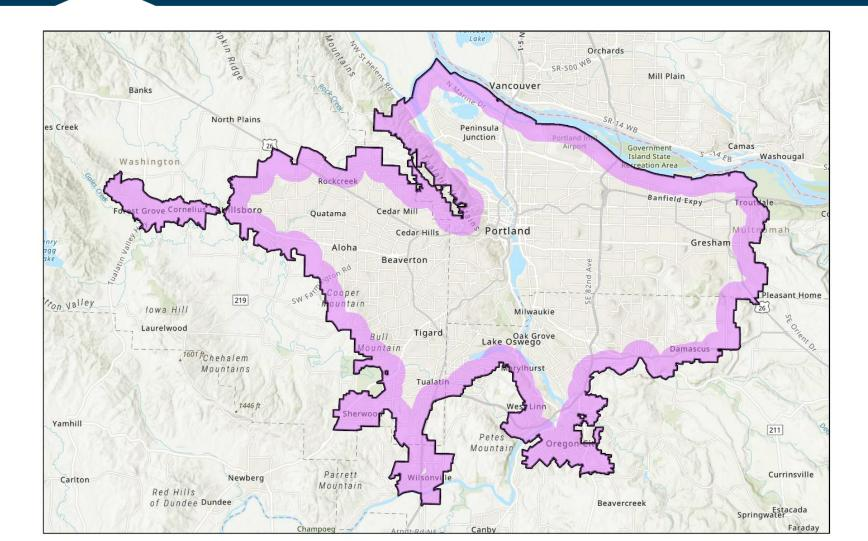
 Rough cut of possible candidates using aerial photos and buildable land inventory

2. Fact checking

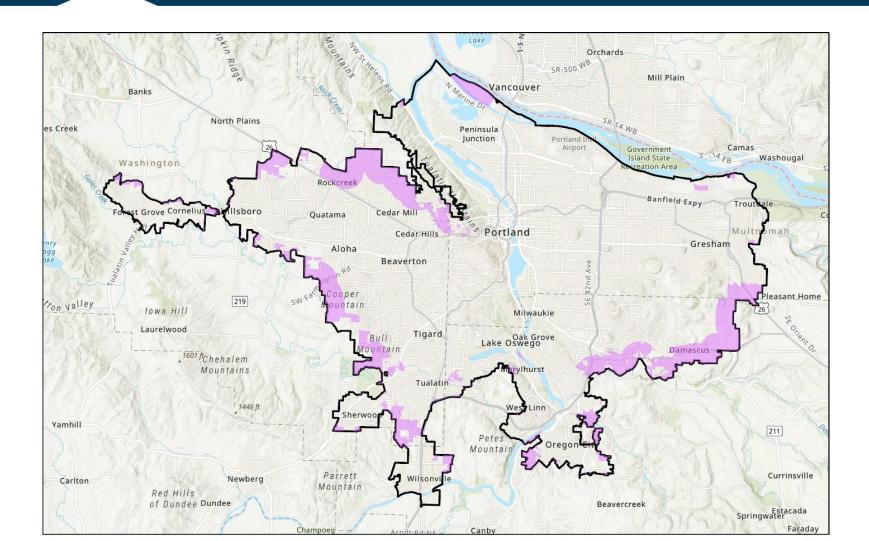
 Consultation with local governments and service districts to confirm planning status



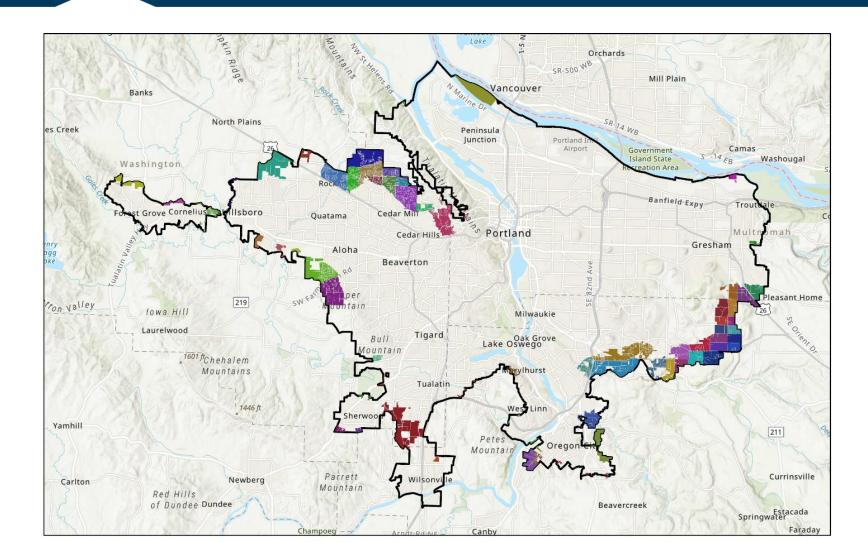
Map a one-mile buffer inside UGB



Identify unincorporated areas



Identify subareas for additional analysis



Considerations used for narrowing options

- Planning, infrastructure and development status
- Time in the UGB
- Parcelization
- Property owner wishes
- Number of exchange areas
- Added to UGB for special purpose
- Environmental features
- Jurisdiction's position

Metro undertook extensive engagement

2022:

- May 18: Metro Technical Advisory Committee
- June 6: North Clackamas Chamber of Commerce
- June 15: Clackamas County Coordinating Committee (Metro subcommittee)
- June 21: Happy Valley City Council
- June 22: Metro Policy Advisory Committee (MPAC)
- June 23: Gresham Chamber of Commerce
- July 20: Westside Economic Alliance
- August 2: Clackamas County Business Association
- August 17: Metro Technical Advisory Committee
- August 24: MPAC
- Sept 8: Damascus Community Planning Organization
- Sept 21: Metro Technical Advisory Committee

Engagement (ctd.)

Sept 21:

Sept 28:

October 5:

October 13:

October 17:

October 26:

November 1:

November 9:

December 1:

December 5:

2023:

January 4:

January 5:

January 19:

February 2:

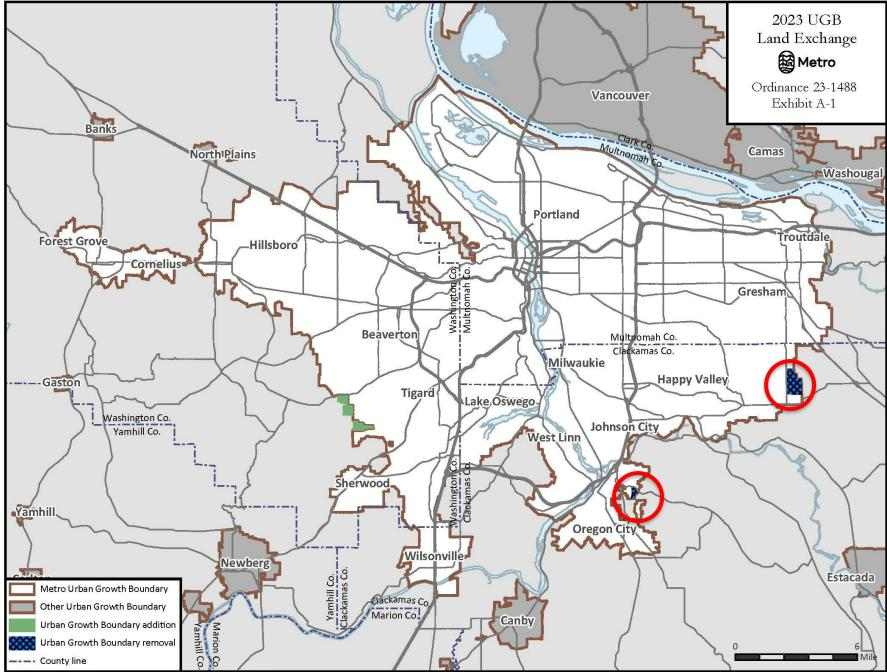
Clackamas County Board of Commissioners MPAC Oregon City Board of Commissioners Homebuilders Assoc. of Metropolitan Portland Washington County Coordinating Committee MPAC Washington County Board of Commissioners MPAC Washington County Planning Directors

Postcards sent to property owners

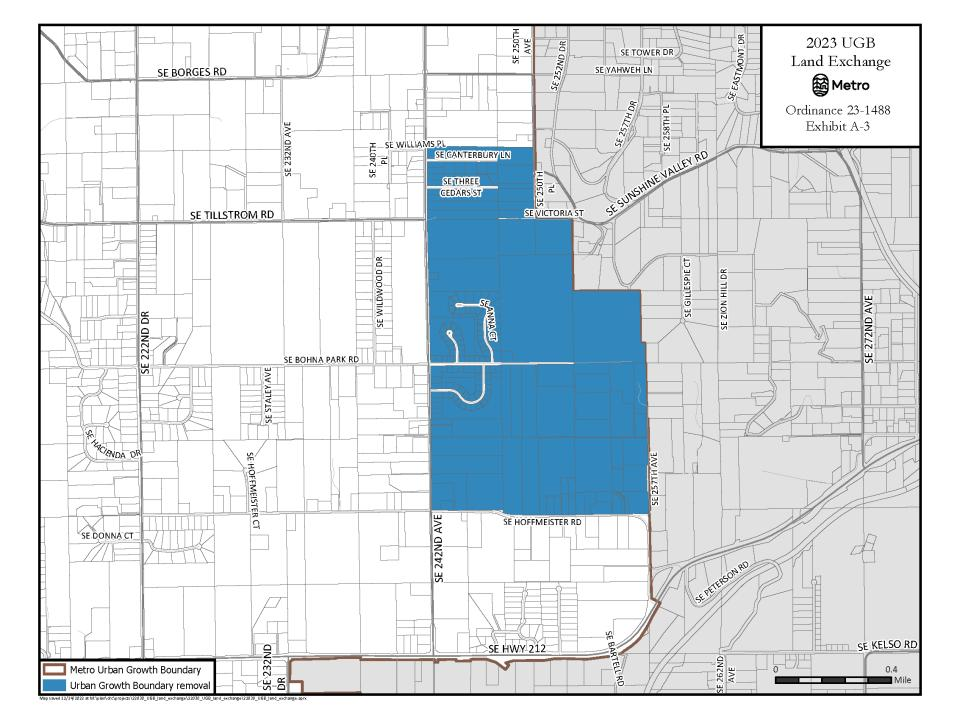
- In-person town hall
- : Virtual town hall

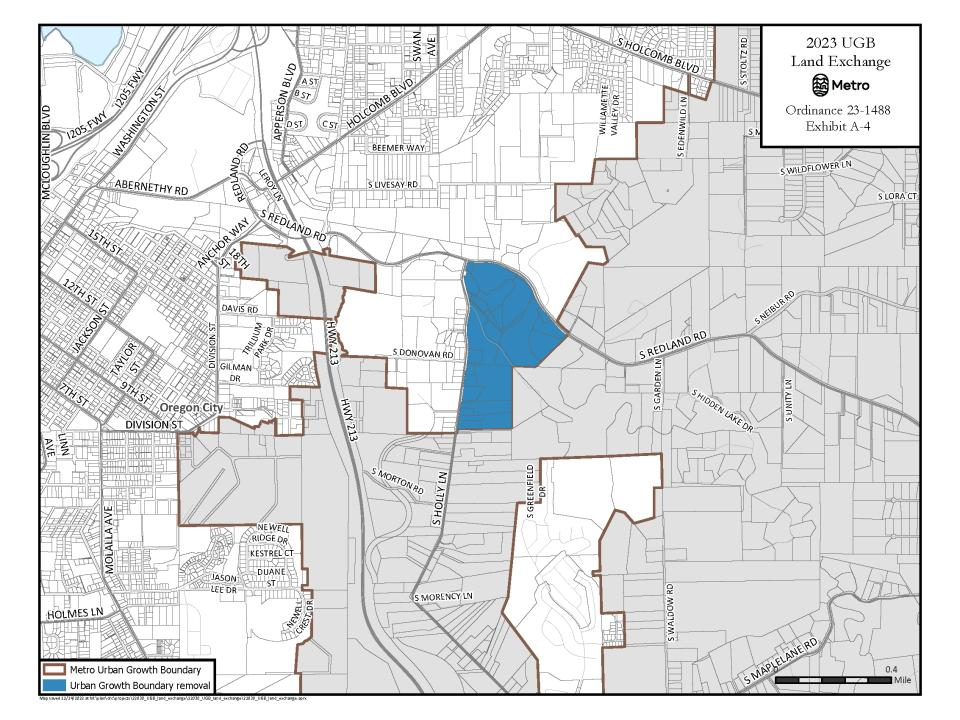
: Metro Council public hearing

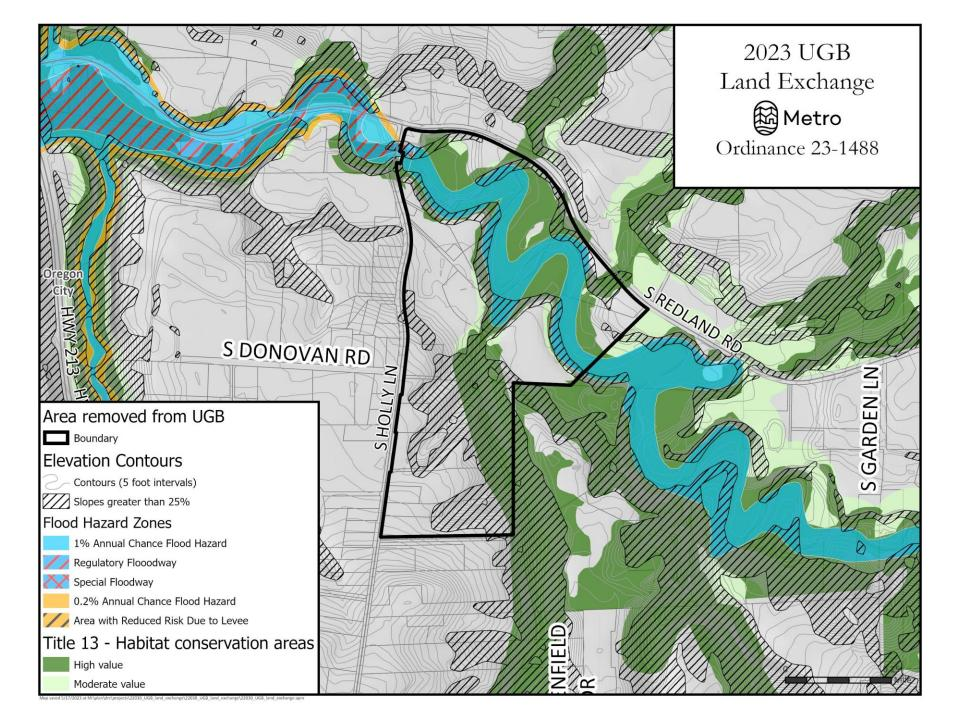
Metro Council decision



Maps aved 12/13/2022 at M:\plan\drc\projects\22030_UGB_land_exchange\22030_UGB_land_exchange\22030_UGB_land_exchange.ap







oregonmetro.gov

