


### 2023-2025 Budget Presentation

Joint Committee on Ways and Means Subcommittee on Natural Resources



Presented by: Doug Woodcock, Acting Director



### **Budget Presentation Overview**

- Agency Overview
- History of Oregon Water Law
- Agency Structure and Governance
- Agency Programs and Key Performance Measures
- Agency 2023-2025 Priorities & Modernization
- Budget Drivers
- Budget and Policy Option Packages
- 15% Budget Reductions



### **Agency Overview**

#### Overview

- Mission
- Goals
  - Integrated Water
     Resources Strategy
  - Strategic Plan
- Historical Perspective
  - Water Law







### **Agency Mission and Goals**

### <u>Mission</u>

To serve the public by practicing and promoting responsible water management

### <u>Goals</u>

- Restore and protect streamflow to ensure the sustainability of Oregon's ecosystem, economy, and quality of life
- Directly address Oregon's water supply needs



### Key Responsibilities

### Oregon's Water Quantity Agency


- Collecting, analyzing, and providing water quantity data
- Protecting public safety
- Distributing water under the system of prior appropriation
- Providing planning, technical assistance, and funding to address water supply needs
- Processing water rights transactions



No federal counterpart



### Who We Serve





### Historical Perspective

- Common Law Doctrine
- 1909 Water Code

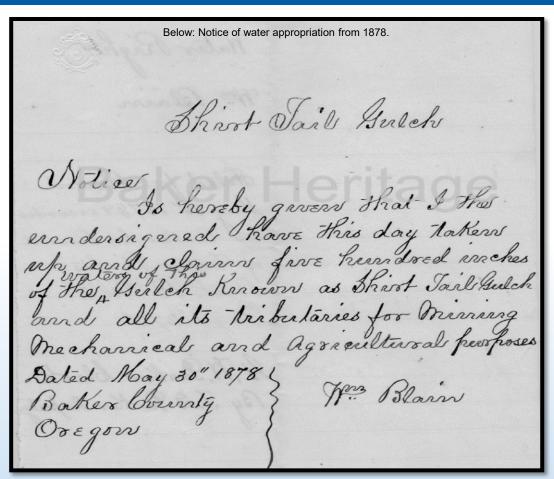
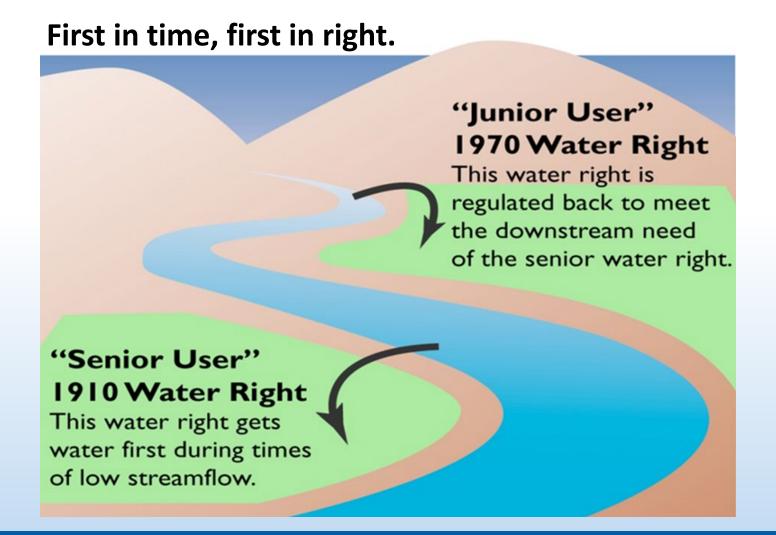


Image Courtesy of Baker Heritage Museum. William Blain, Shirttail Gulch, May 30, 1878. G. W. Parker, clerk, by I. D. Parker, deputy. www.bakerheritagemuseum.com



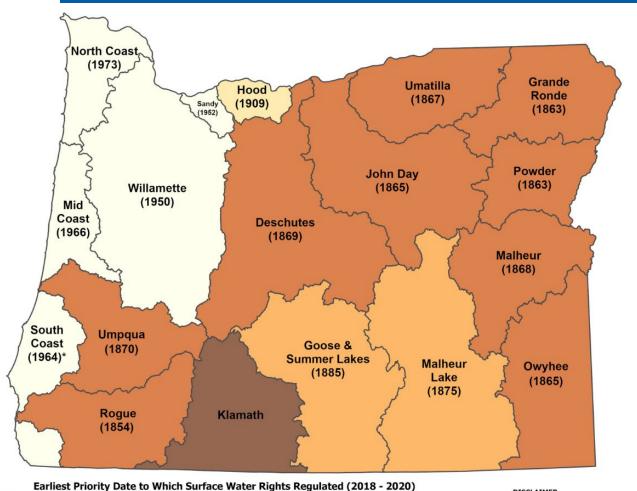
### 1909 Water Code Prior Appropriation Doctrine





### Prior Appropriation Doctrine: Finite Resource

**Earliest Priority** Date in each Basin for which Surface Water Rights are Regulated (2018-2020)





Surface Water regulation by

administrative basin Time Immemorial (most senior water right)

Miles Map prepared by OWRD GIS (rh), 9/26/2022 1854 - 1870 0 10 20 30 40 50 1871 - 1885 Oregon Lambert Coordinate 1886 - 1912 Reference System (EPSG #2992)

1913 - 1976 \*Regulatory years fall outside standard years selected for this map.

#### DISCLAIMER

(state\_2022\_SWregulationdatebyAdminBasin.aprx)

This product is for informational purposes and may not have been prepared for, or be suitable for legal, engineering, or surveying purposes. Users of this information should review or consult the primary data and information sources to ascertain the usability of the information





#### Advancements in Water Law

1909: Oregon Water Code

1955: Ground Water Act

1987: Instream Water Rights Act

1989: Water Allocation Policy

2009: Integrated Water Resources


Strategy

2015: Water Resources Development Program

2019: Dam Safety Modernization

2021: Well Construction

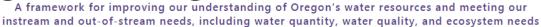
Modernization



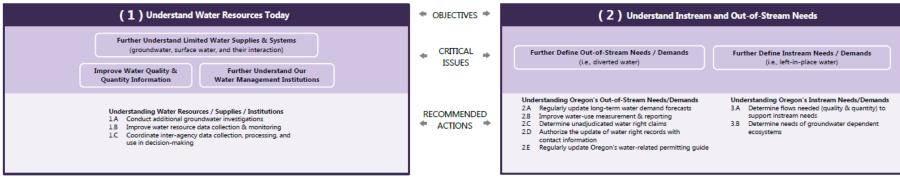


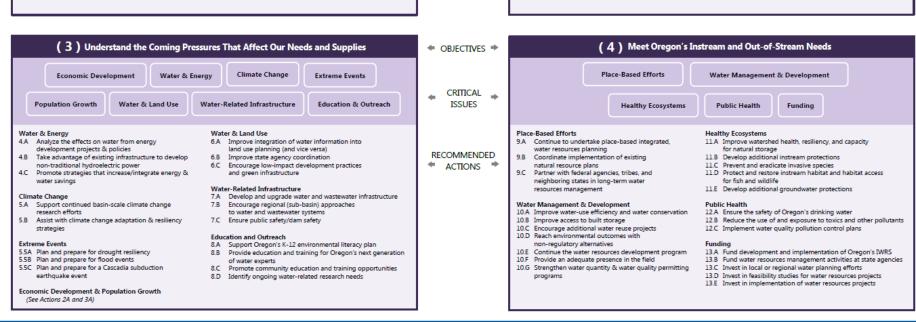
### **Integrated Water Resources Strategy**

#### **Oregon's 2017 Integrated Water Resources Strategy**












### Strategic Plan



Modernize policies and program practices

Work to secure Oregon's water future

Foster a forward-looking team



### Programs and Organizational Structure

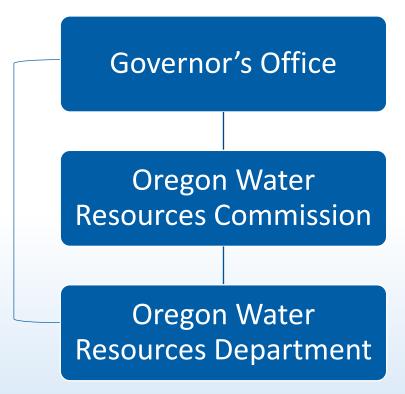
#### Overview

- Organizational Chart
- Divisions and Programs
- Delivery of Services
- Interface with other Agencies





### Agency Governance



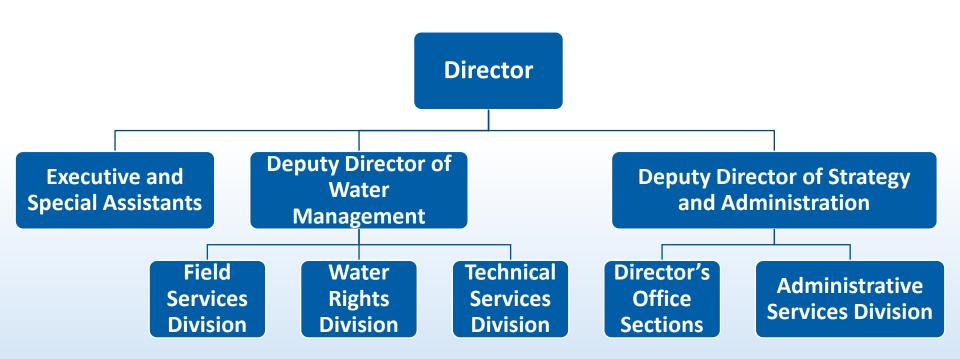
- Kathy Kihara East-Side at Large
- Woody Wolfe Eastern Region
- Chair Meg Reeves West-Side at Large



- Julie Smitherman- Southwest Region
- Eric Quaempts North Central Region
- Joe Moll West Central
- Jan Lee Northwest Region



### Divisions and Programs





# Programs Snapshot: Working as a Team to Deliver Services

#### **Director's Office**

- Legislative, rulemaking, & policy coordination
- Public records, public engagement, & communications
- Integrated Water Resources Strategy & Strategic Plan
- Government-to-Government and environmental justice
- Commission support
- Water planning and complex water issues
- Grant and loan funding

#### **Field Services**

- Regulation and distribution of water
- Well inspections
- Data collection
- Assist with dam inspections
- Provide local assistance and support

#### **Water Right Services**

- Water right transactions
- Customer service
- Hydroelectric licensing
- Adjudications
- WaterManagement andConservationPlanning

# Administrative Services

- Fiscal, contracting, procurement, budget
- Human Resources
- Information Technology
- Facilities
- Support services
- Payroll

#### **Technical Services**

- Dam safety
- Surface & groundwater science
- Well construction
- Water use reporting
- Drought and flood technical assistance



### Divisions and Programs

# **Water Rights Services Division**

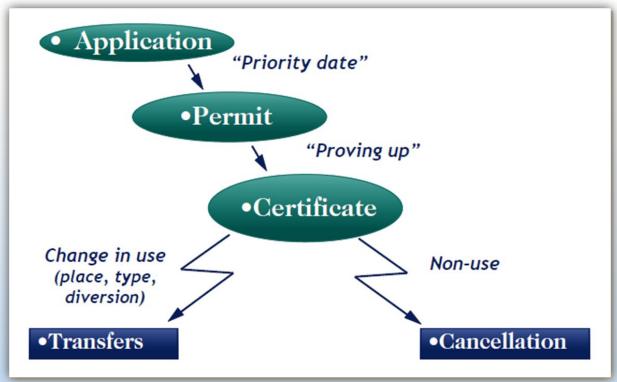


### Water Right Services Division

Processing water rights transactions from application to certification or decree and providing customer service

Water right applications

- Permits
- Extensions
- Protests
- Certificates
- Transfers
- Adjudication





### Water Right Services Division

### Hydroelectric Program

 Managing Oregon's hydroelectric licensing and reauthorization






### Water Right Services Division

#### Conservation

- Protecting and conserving flows for instream purposes
- Helping municipalities conserve water
- Allocation of conserved water



# WATER MANAGEMENT AND CONSERVATION PLANS

OAR DIVISION 690, CHAPTER 86

A Guidebook for Oregon Municipal Water Suppliers March 2015 (2<sup>nd</sup> Edition)





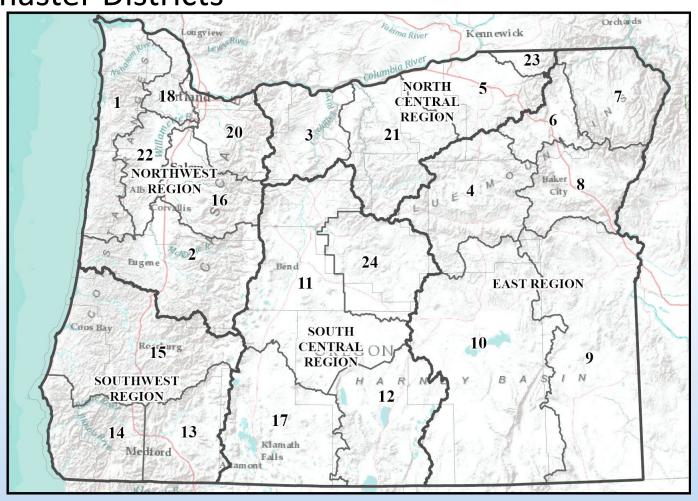
### Divisions and Programs

## **Field Services Division**



### Field Services Division

#### **Watermaster Districts**





#### Field Services Division

#### Water Management

- Distribution and regulation to satisfy senior water rights and address unauthorized water use
- Hydrologic measurements

Local contact for outreach and customer service





### Field Services Division

### Well and Dam Safety Inspections

 Assess proper construction and maintenance of wells and assist with dam inspections to protect the public and groundwater resources





### Divisions and Programs

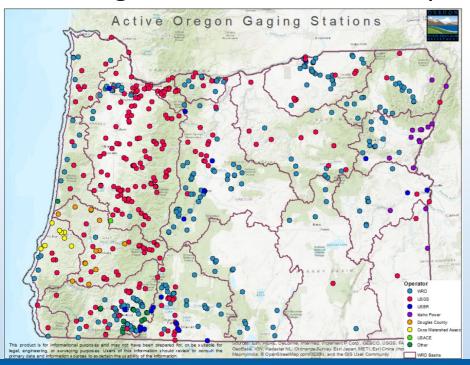
## Technical Services Division



#### **Technical Services Division**

#### Surface and Groundwater Science

- Analyzing surface and groundwater data vital to understanding and managing water resources
- Drought and water availability & trend monitoring

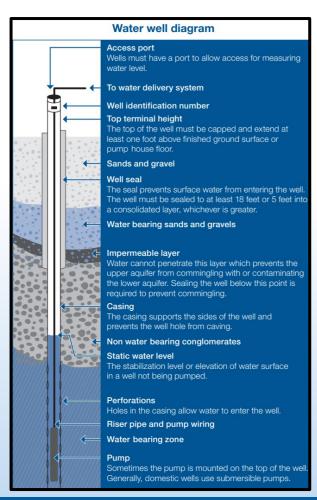






#### **Technical Services Division**

### Well Construction Compliance



 Proper well construction, alteration, maintenance, & abandonment to protect the public and groundwater






#### **Technical Services Division**

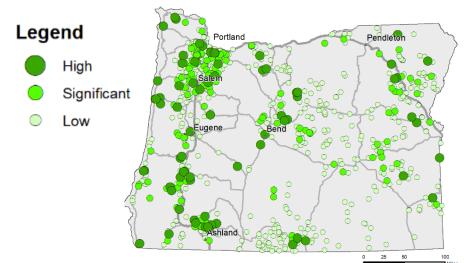
### Dam Safety Program

 Working to protect people, property, & public infrastructure while preserving the benefits of dams



**OWRD Regulated Dams** 







### Divisions and Programs

### Administrative Services Division



#### Administrative Services Division

#### **Business Services**

 Managing agency financials, facilities, and support services

# **Employee Services**

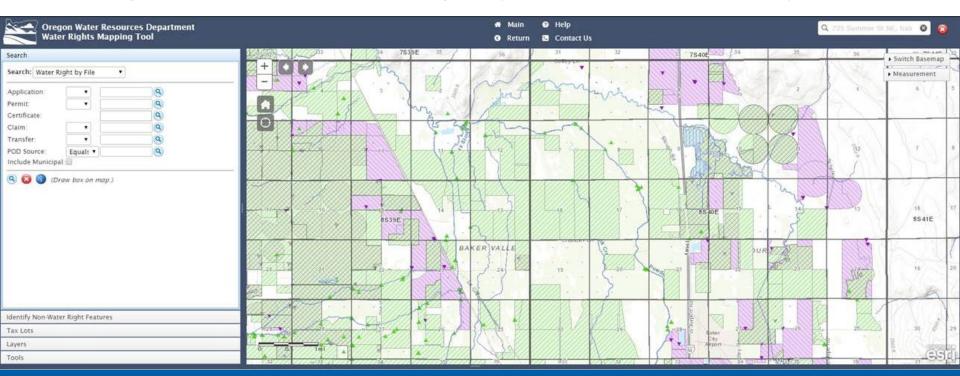
 Supporting a professional workforce and promoting integrity, diversity, and respect.



#### Administrative Services Division

#### Information Services

- Developing & managing critical information technology foundational for decisions on water allocation, distribution, & planning
- Making data accessible to the agency, water users, and the public





## Divisions and Programs


## Director's Office



#### Director's Office

Overseeing the management of the agency as well as policy & strategic direction

- Commission support
- Special projects and strategic initiatives
- Leadership on Diversity, Equity, and Inclusion
- Legal coordination





#### Director's Office

### **Policy Section**

- Legislative coordination
- Rulemaking
- Public Records Requests
- Media and Communications
- Integrated Water Resources Strategy
- Tribal Relations





#### Maintaining Your Well After Wildfire

#### Water Well Issues After Wildfire

This handout identifies a number of issues that may occur with water well systems following a wildfire and provides a list of contacts and resources.

#### **Electrical Hazards**

Exposed electrical wiring to the well poses a significant safety hazard due to the potential for electric shock. There is the potential for an electrical short to the metal casing or other infrastructure at the wellhead.

Drilled Wells and Water System Damage Some drilled wells may be damaged by wildfire. For example, most domestic wells have steel casing that rises at least one-foot above land surface. Within the well, PVC liners, a sanitary seal with rubber gasket, or PVC pipes may be melted or damaged. Outside of the well casing is the well seal. The seal may be damaged by the fire and could allow surface contaminants to flow into the groundwater. Well houses, pipes, pressure tanks, and storage tanks should also be inspected for damage.



#### Director's Office

### Planning, Collaboration, and Investments Section

 Helping Oregonians plan for and address integrated solutions for instream and out-of-stream water supply needs, complex water challenges and an uncertain water future.



Strategic Investments



Adaptive Planning



Cooperative Partnerships



Accessible Information



Effective Coordination



### **Programs with Agency Partners**

Water touches every aspect of our lives; requires collaboration

- New water rights and extensions
- Hydroelectric
- Planning
- Evaluation of Grants
- Integrated Water Resources Strategy
- Drought, Climate, Natural Hazards
- Data collection, including groundwater studies
- State Scenic Waterways
- Complex issues, policy and projects (ex. Data Portal)
- Shared Services: Payroll, IT, Human Resources, Fiscal, Contracts



## **Agency Performance**

### Overview

Key Performance Measures







## **Key Performance Measures**

## KPMs not being met

#	Description	Target	Actual
1	Flow restoration	32%	26%
3	Monitor compliance	99%	96%
4	Streamflow gaging (since 2001)	25%	14%
8	Significant diversions with measurement devices	1,265	1,113
10	Water right application processing	55%	18%
11	Transfer application processing	40%	26%
13	Water use reporting	85%	79%



## Key Performance Measures

### KPMs not being met

KPM #	Customer Service KPMs - % rating service as "good" or "excellent"	Target %	Actual %
14	Overall	90	60
14	Accuracy	90	61
14	Availability of Information	90	59
14	Expertise	90	71
14	Helpfulness	90	69
14	Timeliness	90	43



# Budget Drivers, Agency Improvements, and Policy Option Packages

#### Overview

- Changes in the past six years
- Process improvements
- Budget Drivers





## Agency and Program Changes

#### 2017 - 2019

Klamath Agreements Terminated

#### 2019 - 2021

- Dam Safety Modernization
- Place-based planning sunset moved from July 1, 2019 to July 1, 2023

#### 2021 - 2023


- Well Construction Modernization: HB 2145 Implementation
- Domestic Well Funding Programs
- Basin scale drivers
- Centering Racial and Environmental Justice



## Agency and Program Changes

#### 2021 - 2023 continued

- 2021 Legislative Investment
  - Recruitments and Restructure:
    70 new positions in 2021
  - Dam safety resources
  - Groundwater data
  - Complex Issues
  - Cannabis enforcement and compliance
  - Protest and Contested Case Backlogs
  - Others






### **Process Improvements**

- Strategic plan implementation
- Modernization efforts in:
  - Well Construction
  - Dam Safety
  - Groundwater allocation policy
  - IT
  - Field Services Division
  - Records storage and retention
  - Communications
  - See more efforts in reference materials



## Budget Driver: Increasingly Complex System

- Water rights more than 150 years old; old laws and case law
- Complex technically, legally, and socially



Shart Jail Bulchs

Whise to haveby grown that I the send and parties have the day takend who are hard but the stand who and all it he had been as there I will had been all it he had been the send all it he had been for the send and all it he had been the had been to the house of the house o

CERTIFICATE OF WATER RIGHT

TH UMPQUA RIVER, A TRIBUTARY OF UMPQUA RIVER for DOMESTIC RIGATION OF 1.5 ACRES.

282. The date of priority is APRIL 27, 2005. The amount of water to which this ally used beneficially, and shall not exceed 0.029 CUBIC FOOT PER SECOND USE. AND 0.019 CFS FOR IRRIGATION, measured at the point of diversion.

The period of use is year round for domestic use; March 1 through October 31 for irrigation.

The point of diversion is located as follows:

Twp	Rng	Mer	Sec	Q-Q	DLC	Measured Distances
26 S	6 W	WM	23	NW SE	47	POD 2 – 400 FEET SOUTH AND 1150 FEET EAST FROM C1/4 CORNER, SECTION 23

The amount of water used for irrigation under this right, together with the amount secured under any other right existing for the same lands, is limited to a diversion of ONE-EIGHTIETH of one cubic foot per second and 2.5 acre-feet for each acre irrigated during the irrigation season of each year.

A description of the place of use is as follows:

Twp	Rng	Mer	Sec	Q-Q	DLC	Acres
26 S	6 W	WM	23	NW SE	47	1.5


Measurement, recording and reporting conditions:

A. The Director may require the water user to install a meter or other suitable measuring device as approved by the Director. If the Director notifies the water user to install a meter or other measuring device, the water user shall install such device within the period stated in the notice. Such installation period shall not be less than 90 days unless special circumstances warrant a shorter installation period. Once installed, the water user shall maintain the meter or measuring device in good working order and shall allow the watermaster access to the meter or measuring device. The Director may provide an opportunity for the water user to submit alternative measuring procedures for review and approval.



## Budget Driver: Need for Data

- Limited supplies and increased demands results in the desire for more innovative and precise management
- Data necessary for:
  - Planning
  - Water management
  - Infrastructure design
  - Identifying solutions



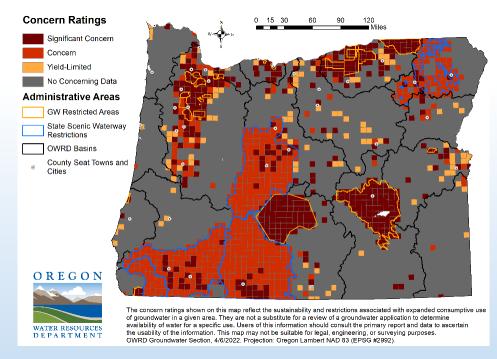


# Budget Driver: Surface and Groundwater Availability

## Surface water availability for allocation in August

#### Umatilla Grande Ronde Powder Willamette Deschutes Umpqua Coast Goose &\_ Malheur Lake Owyhee Lakes South Coast August Available Streamflow Surface Water Bodies Lakes No Data 100.1 - 1000 Calculated at 80% Exceedance Streams No Water Available 1000.1 - 10000 istrative Boundaries 0.1 - 10 OWRD Basins 10.1 - 100

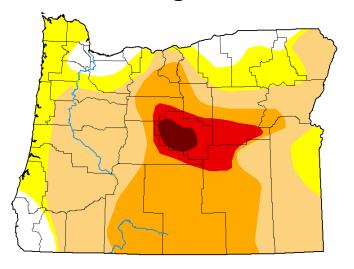
# Groundwater Availability Concern Ratings





## Budget Driver: Drought

### U.S. Drought Monitor – March 21, 2023



#### Intensity:

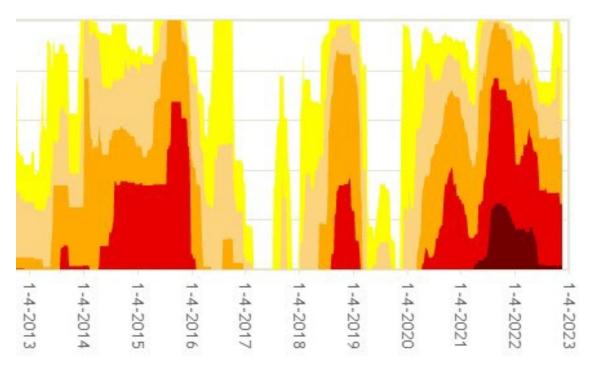
D0 - Abnormally Dry

D1 - Moderate Drought

D2 - Severe Drought

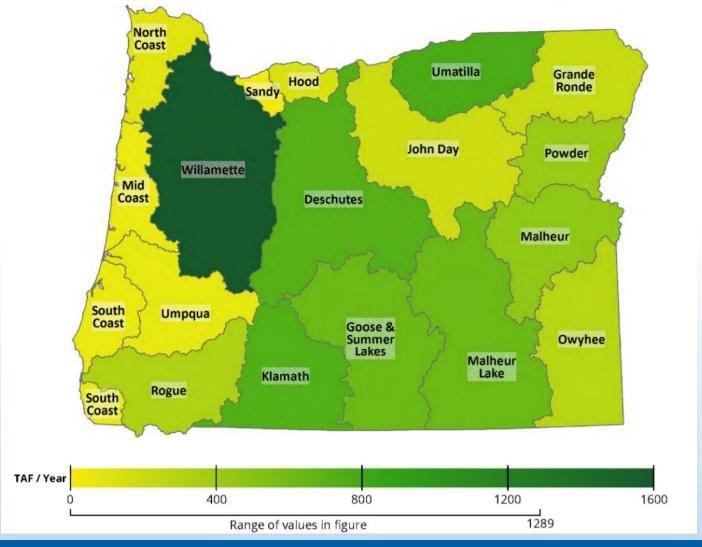
D3 - Extreme Drought

D4 - Exceptional Drought



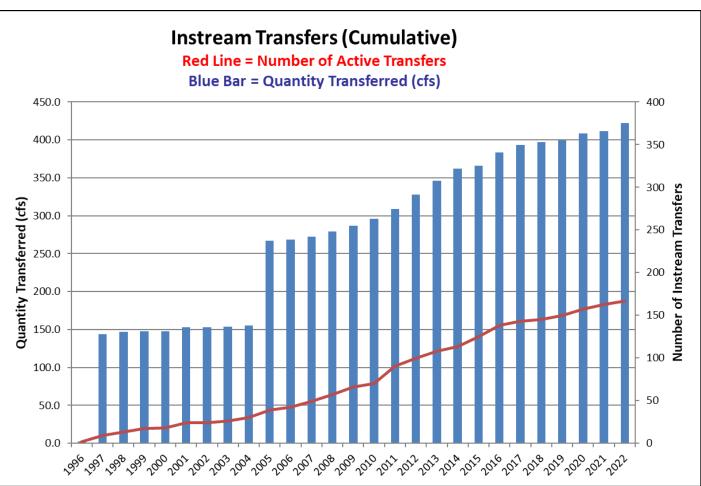


### Budget Driver: Demand for Water





## Budget Driver: Instream Flow Needs









# Budget Driver: Aging Water Infrastructure





## Budget Driver: Addressing Complex Issues

- Place-Based Planning
- Deschutes Basin
- Klamath Basin
- Willamette Basin
- Umatilla Basin





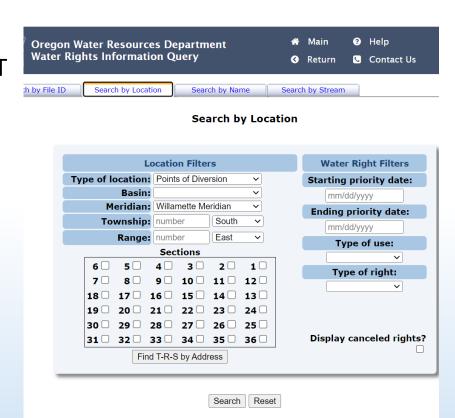
- Walla-Walla Subbasin
- Greater Harney Valley
- Other emerging basins



## Other Budget Drivers: Challenges

#### Strain on Agency Foundations

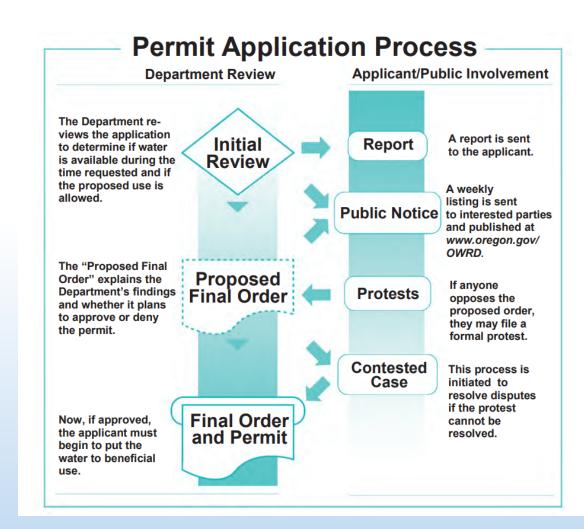
- Fiscal / HR / Policy / Public Records / IT / Management
- Increasing Importance of Information Technology
  - Data quality / Old Systems / Ability to integrate across databases
  - High demand for integrated and user friendly Data
- Contentious Nature of Water: Increased Legal Expenses





## Other Budget Drivers: Challenges

- Water Right
   Transactions and
   Protests Backlogs
- Fee Revenues inadequate to support programs
  - Difficult for fees to keep up with cost increases or support improved services
  - Review fee-based programs and develop recommendations





## 2021 Unresolved Budget Issue

\$1.5 million in OWRD budget from 2021 for equitable water access and indigenous energy resiliency

- OWRD lacked authority to spend the funds
- Disappropriated from OWRD budget in 2023 (HB 5045)
- Understanding is intention to reappropriate for next biennium
  - Current discussion is to provide funds to University of Oregon and possibly Portland State University



## **Agency Budget Information**

### Overview

- BudgetInformation
- Agency Reductions



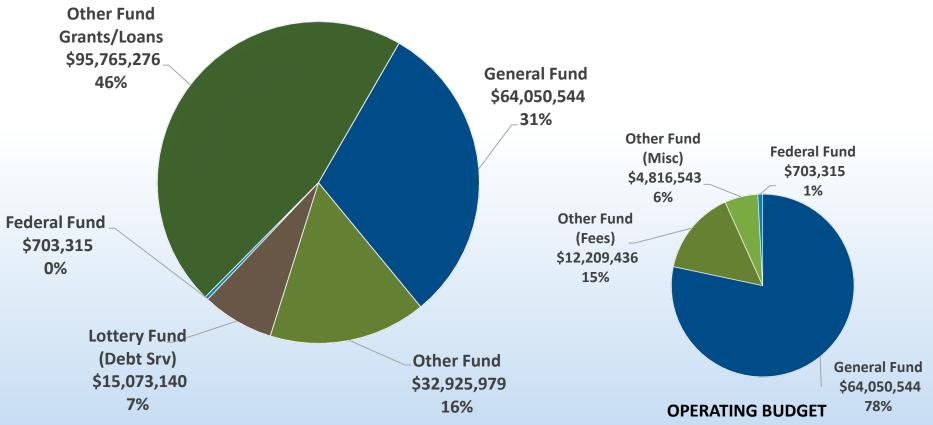


## **Budget Information**

#### **Governor's Recommended Budget**

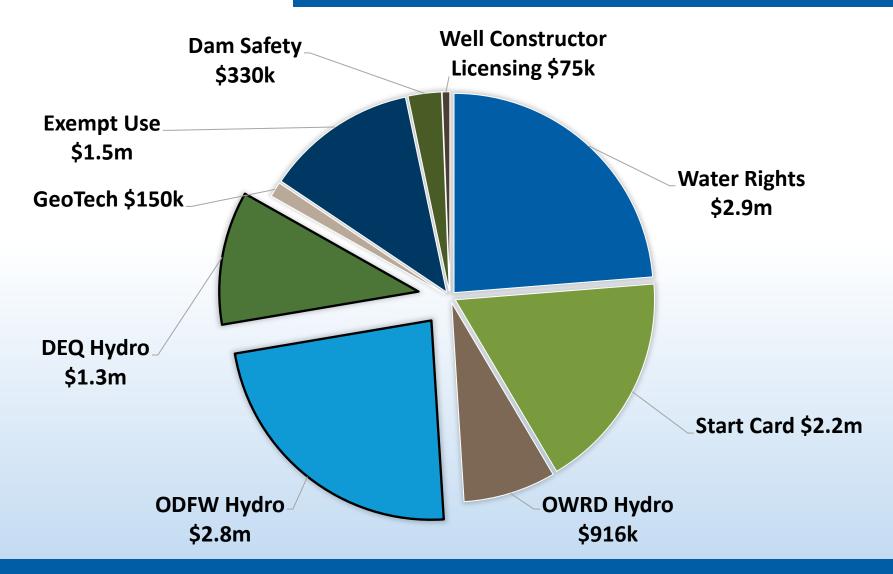
Total: \$208,518,254

Positions: 244/236.20 FTE



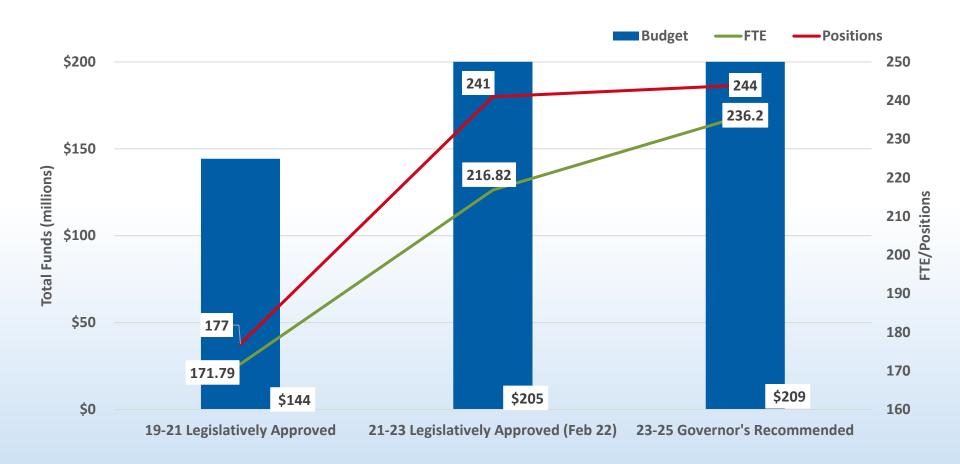


### Fee Revenues





## **Budget Comparison**





# Governor's Budget Policy Option Packages: Additions

 Package 101 – Facilitate Interagency Work & Implement IWRS – \$371k GF; 1 FTE / 1 position

Makes current limited duration position from 2021-2023 budget to a full-time permanent position to coordinate, develop and implement IWRS

 Package 105 – American Rescue Plan Act Carry Over – \$15.9m OF

Various efforts remaining from 2021-2023, estimated costs

 Package 107 – Feasibility Studies, Water Projects, & Wells – \$23.3m Total Funds \$1m GF; \$22.3m OF

Funds Water Project Grants and Loans, Feasibility Study Grants, Well Abandonment, Repair and Replacement Fund and costs associated



# Governor's Budget Policy Option Packages: Additions

- Package 108 Water Rights and Protest Backlog Reduction
  - \$852k GF; 4.00 / 5 positions

Extends four limited duration staff and adds one limited duration water rights compliance specialist

 Package 110 – Centering Equity in Agency Programs & Policy – \$449k GF; 1.76 FTE / 2 positions

Funds two positions to advance environmental and racial justice and diversity, equity and inclusion across programs and culture



## Governor's Budget Policy Option Packages: Additions

• Package 111 – Water Use, Supply, and Availability Data – \$1.3m GF; 3.26 FTE / 4 positions

Critical for modernizing systems and datasets required to update the Water Availability Reporting model and tool

 Package 115 – Supporting Resolution of Complex Issues – \$1.5m GF

Facilitation funding for Confederated Tribes Umatilla Indian Reservation (CTUIR) water rights settlement

Package 091 – Additional Analyst Adjustments \$800K

Includes funding for Harney County work (\$200k) and work associated with basin studies (\$600k)



# Governor's Budget Reduction Packages

- \$2.9m in increased vacancy savings
- Evapotranspiration project funding \$325k (cannabis)
- Evapotranspiration hydrologist \$206k (cannabis)
- Water Measurement Cost Share base budget \$106K
- Outreach and facilitation funds \$450k
- Groundwater study and observation well funds ~\$448k
- Gaging station funds \$163k
- Two assistant watermasters \$368k GF
- DAS Services and DOJ Costs ~\$408k GF and ~\$58k Other Funds



## 15% Reduction Options

- 15% List not included in GRB
  - Forego inflation in targeted line item budgets (\$148k)
  - Feasibility Study Grant funding (\$391k)
  - Delaying Walla Walla Basin Study (\$241k)
  - Water Budget funding (HB 2018) (\$785k)
  - Delaying Harney CREP implementation (\$384k)
  - Vacant positions
    - Enforcement, Surface Water, Groundwater, PCI, IT
  - Filled positions
    - Field, Groundwater, Water Rights, IT



## Long Term Vacancies

Long term vacancies fall into three main categories:

- Positions being kept vacant pending permanent finance package, aligning budget with operational structure
- Positions being held open to fund other positions
- Positions being held open to administratively manage fee balances



### Conclusion

- Finite resource combined with demand for water will continue to increase need for agency services
- Significant challenges ahead to manage water sustainably
- Agency will continue to seek collaborative approaches where possible
- 2021 investments will allow progress in some key areas
  - 2021-2023 focus on recruiting and training new staff
  - Workload challenges in foundational supports
  - Fee supported programs topic for 2025
- Sustained and focused investment over time is necessary to ensure sustainable water resources into the future



## **Questions?**

