



Department of Land Conservation and Development



Palmer Mason, Senior Policy Advisor Matt Crall, Planning Services Division Manager

House Special Committee on Wildfire Recovery - Monday April 5, 2021



DLCD Staff

Supporting Recovery


- Coordination
- Flood Hazards
- Development Code
- Economic Development
- Mapping & Geographic Information Systems



DLCD Staff

Regional Representatives


- Physically located throughout Oregon
- Regular support for local governments



Funding

DLCD Planning Grants

- Technical Assistance Grants
- Grant Young Memorial Grants for Small Cities and Counties
- Housing Implementation Grants



Funding

Transportation and Growth Management Joint Program with Department of Transportation

- Immediate Assistance
 - Highway 99 Corridor & Bear Creek Greenway
 - Blue River Complete Community
- 2021 Grant Applications

Lincoln County Multi-Jurisdictional Natural Hazard Mitigation Plan


Lincoln County, Cities, and Special Districts of: Lincoln County, Cities, and Special Districts of: Depoe Bay, Lincoln City, Newport, <u>Siletz</u>, Toledo, Waldport, Yachats, Central Lincoln PUD,











Effective February 9, 2021 through February 8, 2026

Funding

Natural Hazard Mitigation Planning

- DLCD staff develop plans for local governments
- Funded by FEMA grants

FEMA

Recovery Phase

State Recovery Functions (SRF)

SRF 1:	Community Planning and Capacity Building Fs 4, 5, 7, 13, 14, 16)
(20134, 3, 7, 13, 14, 10)	
SRF 2:	Economic Recovery
	(ESF 18)
SRF 3:	Health Services
	(ESFs 8, 17)
SRF 4:	Social Services (ESFs 6, 11, 15)
SRF 5:	Disaster Housing
(ESFs 6, 15)	
SRF 6:	Infrastructure Systems
(ESFs 1, 2, 3, 12)	
SRF 7:	Natural and Cultural Resources
	(ESFs 10, 17)

Coordinating

State Recovery Function 1:

Community Planning and Capacity Building

- FEMA staff
- With other state recovery functions (SRF)
 - SRF 2 Economic Recovery
 - SRF 5 Disaster Housing