

## COLUMBIA RIVER GORGE NATIONAL SCENIC AREA





Oregon Budget Presentation March 8, 2021 Krystyna U. Wolniakowski Executive Director, Columbia River Gorge Commission



## Columbia River Gorge Commission

- 1986 National Scenic Area Act: 2 Purposes
- Gorge Commission Role
- Key Performance Measures
- Budget Drivers
- Environmental and External Factors
- Commission Priority Initiatives
- 2021-2023 Governor's Budget (Oregon's Share)
- 10% Oregon Budget Reduction Impact
- Policy Option Package #101: Replacing ACCESS

#### National Scenic Area Act Passed By Congress November 17, 1986



The Columbia River Gorge National Scenic Area Act of 1986 is a bold and innovative vehicle which recognizes that a median position between little or no Federal protection for a scenically important area on the one hand, and a wilderness or national park designation on the other, is both prudent and necessary in this age. —Sen. Mark Hatfield<sup>1</sup>



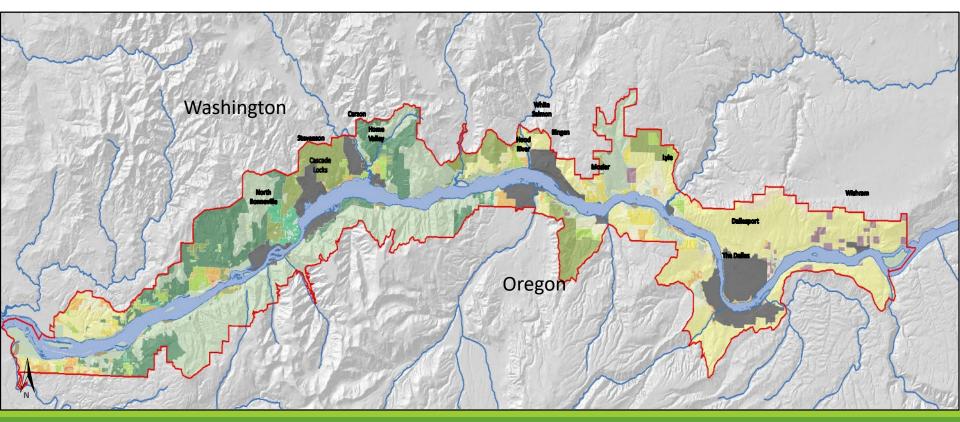
Two Purposes of the National Scenic Area Act (Sec. 3)

(1) to establish a national scenic area to protect and provide for the enhancement of the scenic, cultural, recreational, and natural resources of the Columbia River Gorge; and (2) to protect and support the economy of the Columbia River Gorge area by encouraging growth to occur in existing urban areas and by allowing future economic development in a manner that is consistent with paragraph (1).

Columbia River Gorge National Scenic Area

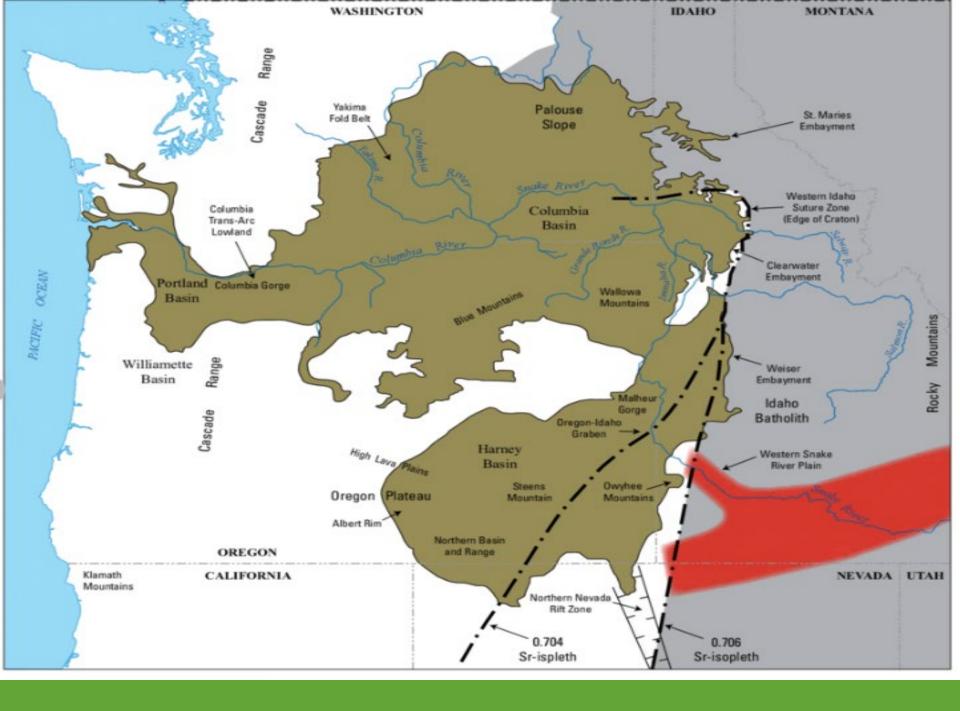
#### 85 miles of the Columbia River 292,500 Acres

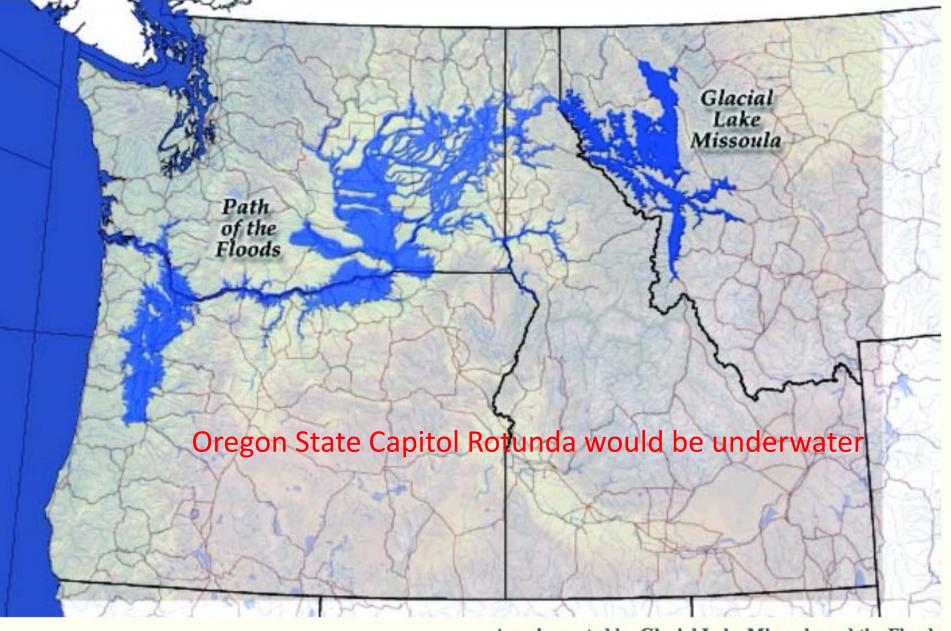
#### Largest and Most Unique NSA in the US



## What Makes the Gorge So Unique?

- Ancient lava flows erupted from fissures in ID, WA and OR and flowed to the coast 17 million years ago
- Columbia Gorge basalts are 3 miles thick
- Missoula Floods shaped Gorge landscape 15,000 years ago
- Only sea level passage through west coast mountains
- Three ecoregions from western cascades, eastern cascades and dry Columbia Plateau
- Hundreds of unique species of plants and wildlife

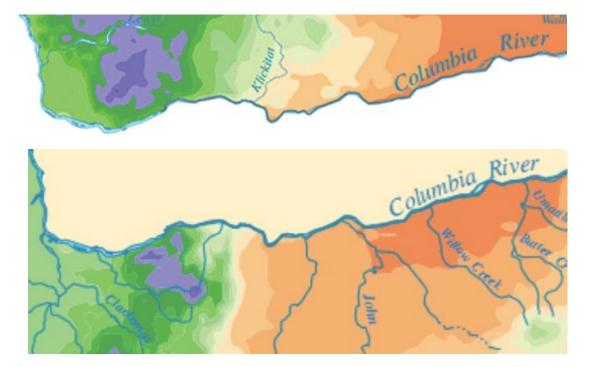




Area impacted by Glacial Lake Missoula and the Floods

# From temperate marine climate, to rain forest, to dry grasslands in 85 miles


**Rainfall in Inches** 



What is the Gorge Commission?

**Bi-state regional planning** agency created by a compact between Oregon and Washington in 1987.

**Mission** is to establish, implement and enforce policies through a long-range comprehensive management plan for the bi-state Columbia River Gorge National Scenic Area to fulfill purposes of the Act, and hear land use appeals within the National Scenic Area.



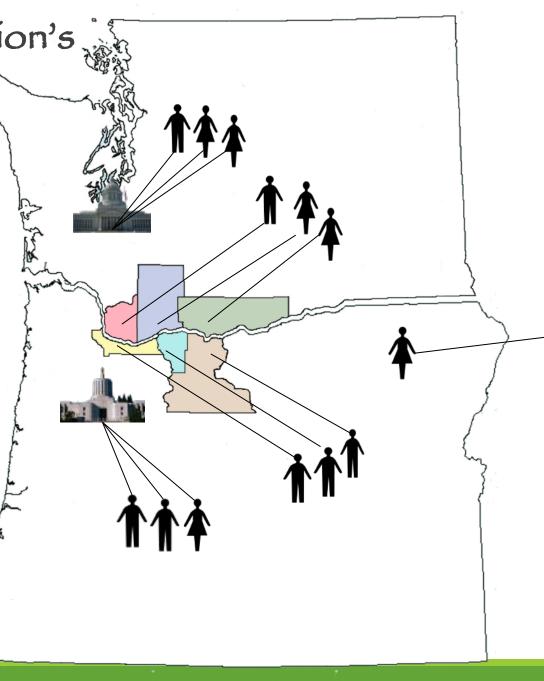
### The Gorge Commission's, 13 Members

Each of six counties county selects a Gorge Commissioner

Two Governors select three Gorge Commissioners

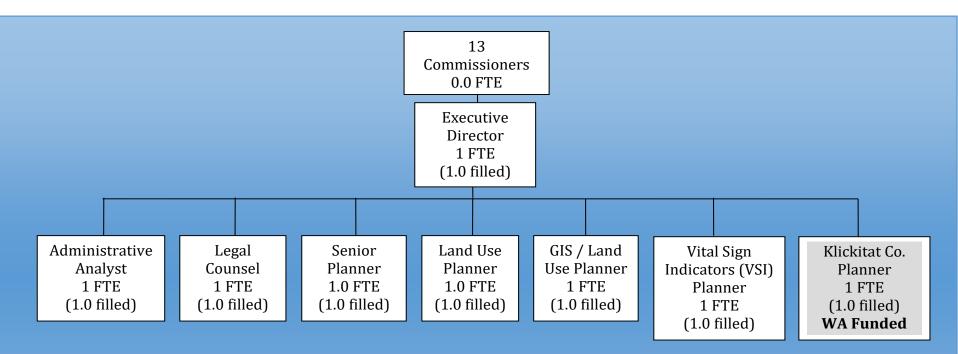
Two of the six are tribal members representing Yakama Nation and Confederated Tribes of the Warm Springs.

The United States Secretary of Agriculture selects one USFS representative





### Organizational Chart: 2019-2021



TOTAL WA FTE authority 8.0 TOTAL FTE filled 8 The Management Plan is protecting our treasured landscape and resources...



...as a vibrant place where 55,000 people live, work, and play.....



with over 3,000,000 US and international visitors each year contributing to the economy

#### Scenic protections

Assure that new development does not diminish the quality of views from key viewing areas



#### Natural protections

Includes protections for native plant, wildlife, and habitats, as well as air and water quality






#### <u>Cultural protections</u>

Includes archaeological and historic resources, and tribal treaty rights









#### **Recreational protections**

Includes access that does not erode the quality of the environment for future users

ñ

### **Economic Development**

Encourages growth in Urban Areas and allow development outside UAs that is consistent with resource protections


Assures that **Agricultural** and **Forest** uses are protected, wineries and commercial recreation allowed



#### Gorge Commission Supports Economic Vitality through:

✓ Certifying Oregon Investment Board Loans for Small Business
 ✓ Certifying Washington Investment Board Loans for Small Business
 ✓ Providing Support Letters for Infrastructure Project Grants
 ✓ Providing Comment Letters on Proposed Developments
 ✓ Working with the Mid-Columbia Economic Development District



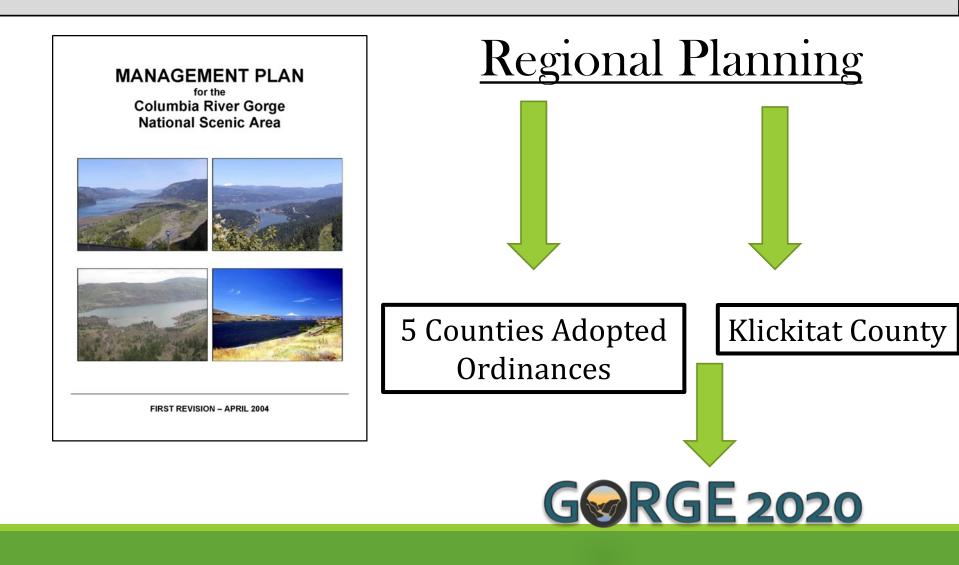


### **Bi-State Inter-Agency Collaboration**

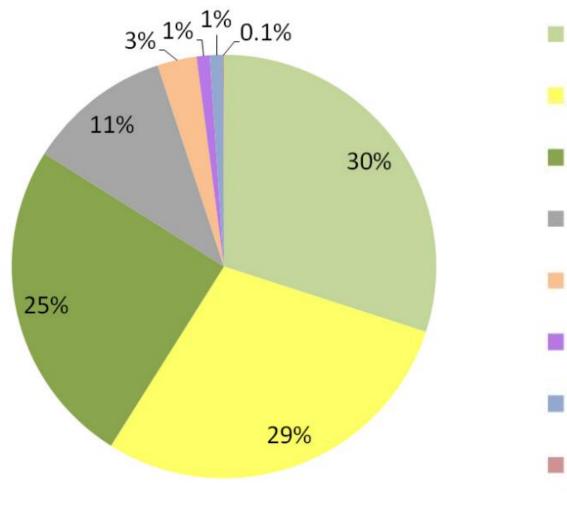
Engage and **coordinate a large web of stakeholders and agencies**, in addition to serving individual & business landowners in our NSA



### Gorge Commission Role



### Land use designations in NSA



Open Space Agriculture Forest Urban Areas Residential Tribal Trust Recreation Commercial and **Rural Center** 



### Management Plan Update



"... at least every ten years, the Commission shall review the Management Plan to determine whether it should be revised." Sec. 6(g)

Revision completed in October 2020

Secretary of Agriculture Concurrence in February 2021

Transmit to Counties to Develop Ordinances March 2021







### Key Performance Measures-2019

- County Decisions: Percentage and number of county decisions where Gorge Commission comments were addressed in the decision <u>Target 90%/Actual 100%</u>
- 2. Percentage of development reviews that are issued in the required timeframe **Target 85%/Actual 83%**
- 3. Customer Service: percentage of customers rating their satisfaction with the agency's customer service as "good" or "excellent", overall customer service timelines, accuracy, helpfulness, expertise and availability of information **Target: 85%/Actual 75%**
- Percent of total best practices met by the Board
  <u>Target 95%/Actual 83%</u>
- 5. Number of Public Presentations <u>Target 40/ Actual 49</u>



### **Budget** Drivers



- Need to Pro-Actively Engage with Counties, Public, Agencies and Treaty Tribes to implement Gorge 2020 Management Plan
- Rapidly Growing Population and Regional Recreation Demands Requires a Coordinated Bi-state Interagency Response
- Need for Thorough and Consistent Monitoring and Review of All County Development Applications and Actions (NSA Act)
- Continue to Review, Issue Permits, Do Inspections for Klickitat County
- Need to Recognize and Plan for Climate Change Impacts on NSA Resources and Tribal Treaty Rights



Environmental and External Factors Affecting Budget Requests



- Address Climate Change Resilience and Adaptation
- Recognize and Incorporate Diversity, Equity and Inclusion Values
- Address County Planning Capacity for NSA Development Reviews—DLCD Grants Driven
- Increase Compliance Monitoring and Enforcement/Oversight
- Address Increasing Public Records Requests with Online/Web-based Capabilities





#### Increase Monitoring, Compliance and Enforcement

- Develop and Adopt a Climate Change Action Plan
- Implement the "Vital Sign Indicators" Program
- Adopt a Diversity, Equity and Inclusion Workplan
- Transition to a *New Information Management System* for Tracking Data/Online Permitting

#### **Climate Change Action Plan**



### Vital Signs Indicators Program

- Monitor the health of the Columbia River Gorge National Scenic Area to assess if we are achieving Management Plan goals
- Vital Sign Indicators *track a change in condition over time*



1988 Memaloose Overlook



2016 Memaloose Overlook



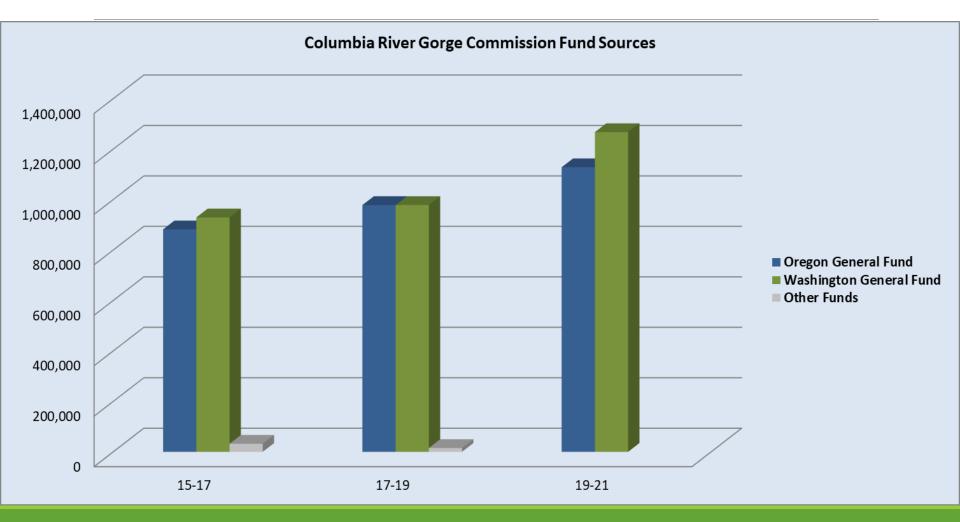




#### **Newly-Adopted DEI Policies in Management Plan:**

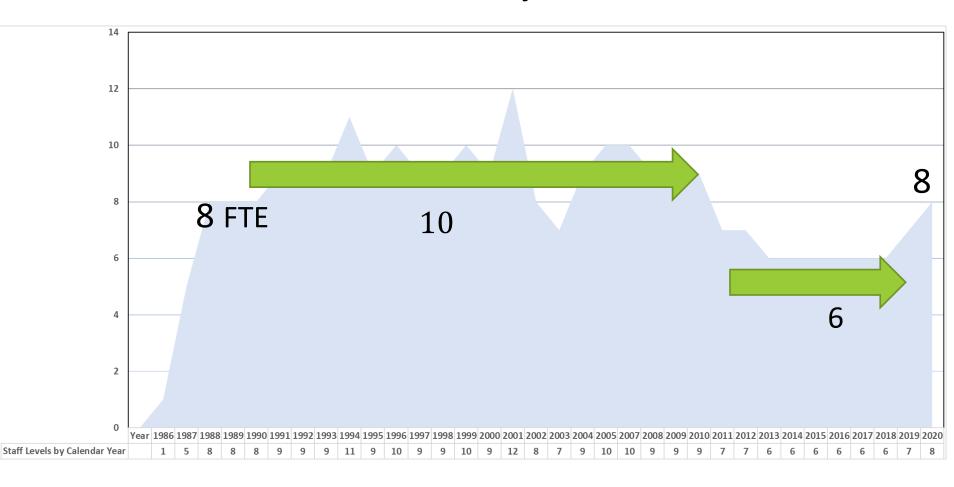
- 1. Adopt a Diversity, Equity, and Inclusion Action Plan to address systemic inequities identified or discovered in our work and policies.
- 2. The Diversity, Equity, and Inclusion Action Plan will include specific measures and outcomes to:
  - a. Ensure a diverse staff and commission;
  - b. Develop and apply an equity lens to implementation of the Management Plan, Gorge Commission operations, and policy decisions; and
  - c. Engage under-represented and marginalized communities in the Columbia Gorge region.
- 3. Based upon the measures and outcomes of the Diversity, Equity, and Inclusion Action Plan, amend the Management Plan.

#### Columbia River Gorge Commission Budget Comparison Over Time 2015 - 2021



### **Columbia River Gorge Commission**

**Staff Levels by Calendar Year** 



#### **Columbia River Gorge Commission**

**Clean Audit Results** FY 2019 and FY 2020

"In accordance with the Interstate Cooperative Agreement between the Washington State Auditor's Office and the Oregon Secretary of State Audits Division, Oregon performed procedures to verify Oregon's share of the Columbia River Gorge Commission's joint expenditures and Commissioners' compensation are in compliance with laws and regulations of the State of Oregon. The results of the Washington audit tests disclosed no instances of noncompliance or other matters that are required to be reported under *Government Auditing Standards*."

> State of Oregon Office of the Secretary of State Audits Division

#### 2021-2023 Governor's Budget

#### **COLUMBIA RIVER GORGE COMMISSION**

FTE and Program Costs - General Fund						
Program	OR FTE	Personnel	Travel/ Transportation	Contracts	Goods/ Services	Total
Joint Account - Oregon Share	0.00	873,870	16,800	65,200	214,871	1,170,741
Package 091 Eliminates Standard Inflation	0.00				-62,791	-62,791
Package 096 DAS Adjustment	0.00				-3,173	-3,173
Option Package 101 Oregon Share	0.00				212,500	212,500
Joint Account w/option package	0.00	873,870	16,800	65,200	361,407	1,317,277
Oregon Commissioner Account	0.00	13,662	13,859		4,502	32,023
Total Oregon Share		887,532	30,659	65,200	365,909	1,349,300

### **Governor's Budget Reductions**

Governor's Budget 5% - 65,964 Elimination of inflation for Services & Supplies - \$62,791

Adjustment to State Government Service Charges - \$ 3,173

All reductions will result in matching reduction of Washington Funds


10% Additional Reduction Detail \$120,407



With Equal WA Reduction Required: <u>-\$372,742</u> out of \$2.25 million for biennium

- Travel
- WA/OR Attorney General Fees
- Goods & Services
- Staff Furloughs and Layoffs
- Capital Equipment
- Eliminate Agency Vehicle/Insurance
- Training & Dues
- Facilities/Service/Rental
- Janitorial
- IT Support Services
- Commissioner's Fund

#### POP 101: Accelerating Our Digital Transformation ACCESS Database Replacement




New Information Management System will improve CRGC workflow, transparency, accountability, and public access to critical past and present information in the National Scenic Area.

#### The Problem: Our systems are very outdated

#### Our system-of-record and paperwork process is inefficient

### We are losing staff time coping with complexity of database queries and repetitive manual data entry & physical case retrieval



#### Manual data entry is inefficient

- Error prone
- Wastes time
- Retrieval hard

#### 34 years of paper files

- Not indexed
- Not searchable
- Not all linked to digital georeferenced information
- County formats vary
  - Duplicate data entry/ paperwork

**OR Enterprise Information Services** 


Information/Data Stewardship

Accountability & Transparency

Track key performance indicators and trends

6.3 5.7 5.2


Similar Stage-Gate Processes as WA to assure agency benchmarks met



### Expected Benefits from POP 101

- Improved service levels to Landowners, provide easy electronic online applications and website downloads
- Speedier collaboration with counties to exchange information for important decisions
- Become nimble, agile and more accurate with our **Public Records Requests**
- Systematize our **Institutional Knowledge**
- **Digitize and index archives** to speed up queries & searches
- Link prior applications, appeals and court decisions to track all decisions and promote transparency

"The fantastic beauty of the Columbia River Gorge has beckoned mankind for over 11,000 years..... In ancient times Chinookan and Sahaptan Indians hunted its mountains and fished along the rivers edge..." Senator Evans, 1986






### Columbia River Gorge Commission Questions?

Krystyna U. Wolniakowski

Krystyna.Wolniakowski@gorgecommission.org

509-713-9623



Columbia River Gorge National Scenic Area: stewards of the future since 1986