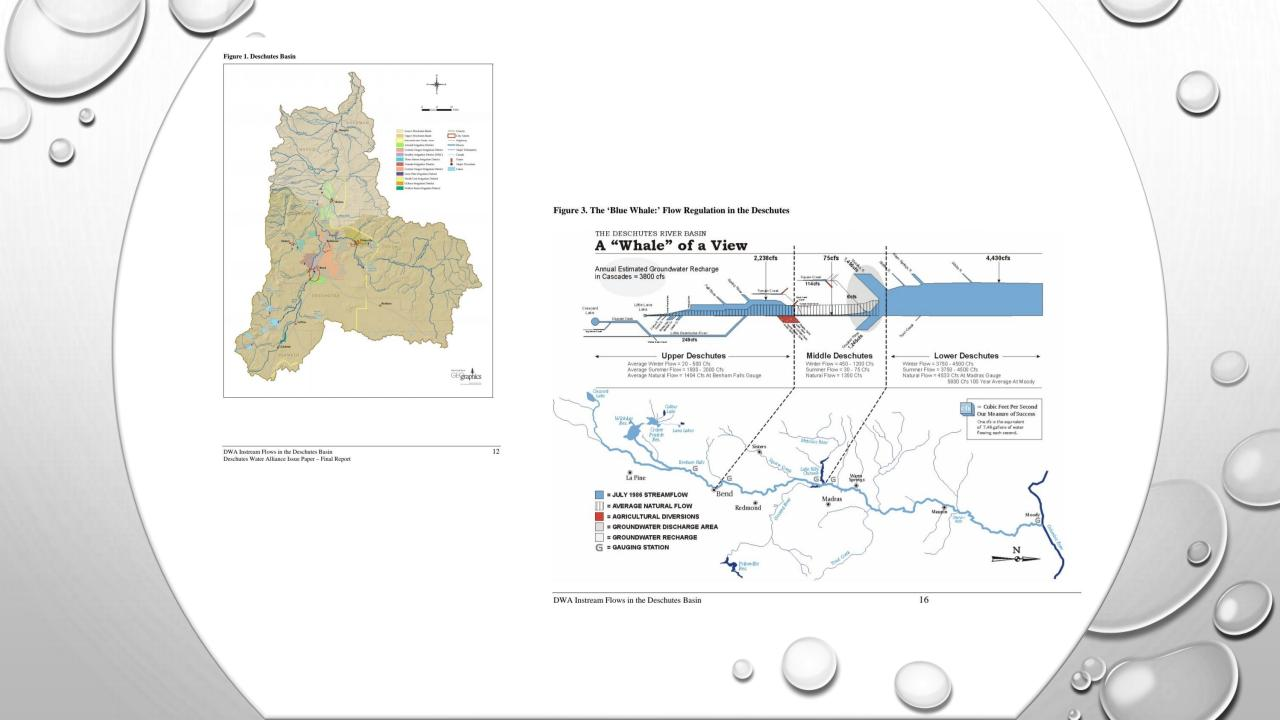


## Doug Riggs

# Central Oregon cities organization

Redmond, madras, bend, Maupin, culver, Prineville, sisters, la pine





92892 Pl

U.S. Department of the Interior U.S. Geological Survey

#### Ground - Water Hydrology of the Upper Deschutes Basin, Oregon

BY MARSHALL W. GANNETT, KENNETH E. LITE JR., DAVID S. MORGAN, AND CHARLES A. COLLINS

Water-Resources Investigations Report 00-4162

Prepared in cooperation with Oregon Water Resources Department; cities of Bend, Radmond, and Sisters; Deschutes and Jefferson Counties; The Confederated Tribes of the Warm Springs Reservation of Oregon; and U.S. Environmental Protection Agency

Portland, Oregon: 2001

Digitized by Google

Original from UNIVERSITY OF CALIFORNIA

U. S. DEPARTMENT OF THE INTERIOR BRUCE BABBITT, Secretary

U.S. GEOLOGICAL SURVEY

Ground-Water Hydrology of the Upper Deschutes Basin, Oregon





U.S. DEPARTMENT OF THE INTERIOR
U.S. GEOLOGICAL SURVEY
Water-Resources Investigations
Report 00-4162



Digitized by Google


Prepared in cooperation with OREGON WATER RESOURCES DEPARTMENT, CITIES OF BEND, REDAKOND, AND SISTERS, DESCHUTES AND JEPPERSON COUNTIES, THE CONFEDERATED TRISES OF THE WARM SPRINGS RESERVATION OF OREGON, and U.S. ENVIRONMENTAL PROTECTION AGENCY

Original from UNIVERSITY OF CALIFORNIA






#### Water Management and Conservation Plans







### SILENT KILLER OF WATER CONSERVATION











