

SOUTHWEST CORRIDOR LIGHT RAIL PROJECT

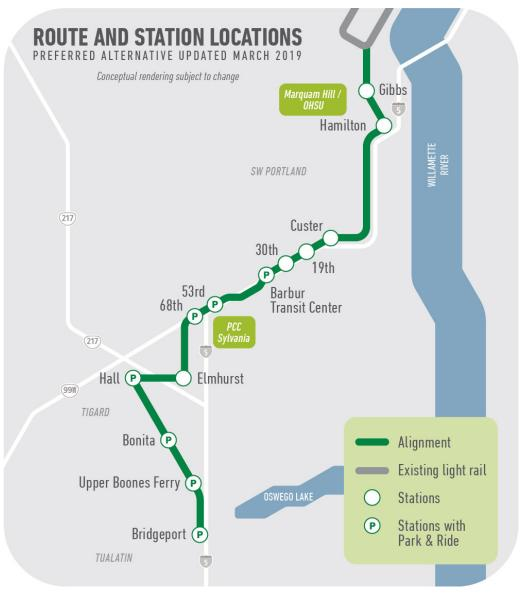
Oregon State Legislature April 19, 2019





Southwest Corridor Alignment

- 12-mile alignment between downtown Portland & Tualatin
- Up to 13 stations
- Serves cities of Portland, Tigard, Durham, Tualatin & surrounding communities
- Easy 30-minute ride between Bridgeport Village & downtown Portland



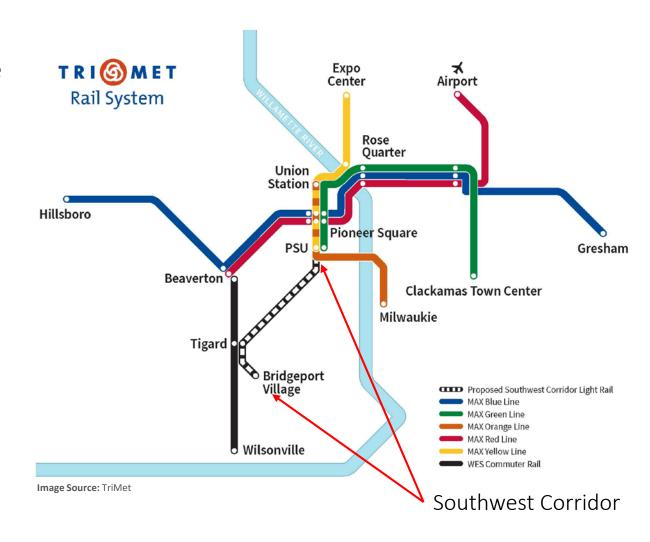






Expands a Multi-Line Regional System

- Provides an alternative to congested highways & streets
- Is critical to region's economic growth & affordable housing
- Frees up roads for transport of goods & services
- Can be catalytic for improvements to streets, trails & natural resources







Connecting Job Centers



Image Source: Where are the Jobs? Employment in America, 2014

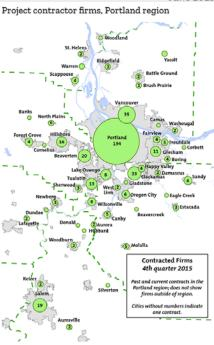




Orange Line Construction Jobs

- Orange Line Over 14,000
- Contractors throughout state and region
- DBE Contracts

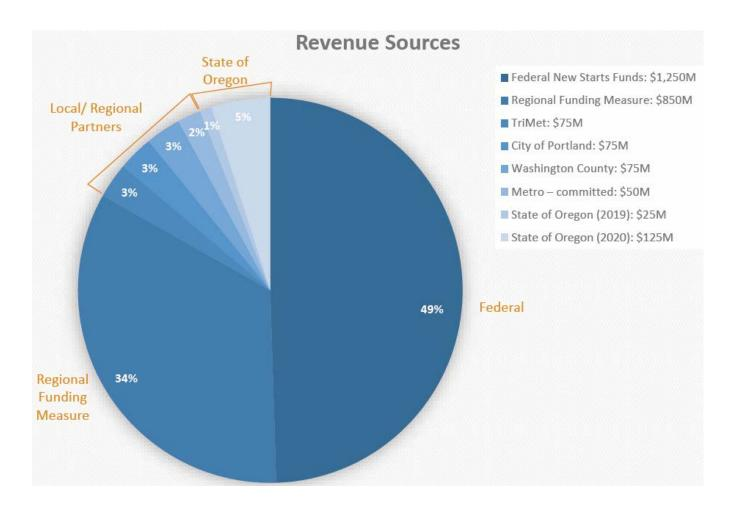
SWC Construction Jobs estimated at 23,000







Project Cost and Proposed Finance Plan



Southwest Corridor Project Cost Target \$2.375b

Image Source: Where are the Jobs? Employment in America, 2014





Helps Focus Regional Growth





75,000 new residentsalong the Southwest Corridor
according to Metro data



Up to 17% increase of congestion on I-5 between Portland and Tigard predicted without the Southwest Corridor



43,000 riders on the line on an average weekday according to TriMet data



Image Source: Casey Braunger, Ankrom Moisan Architects



Image Source: Opus Group





Project Timeline

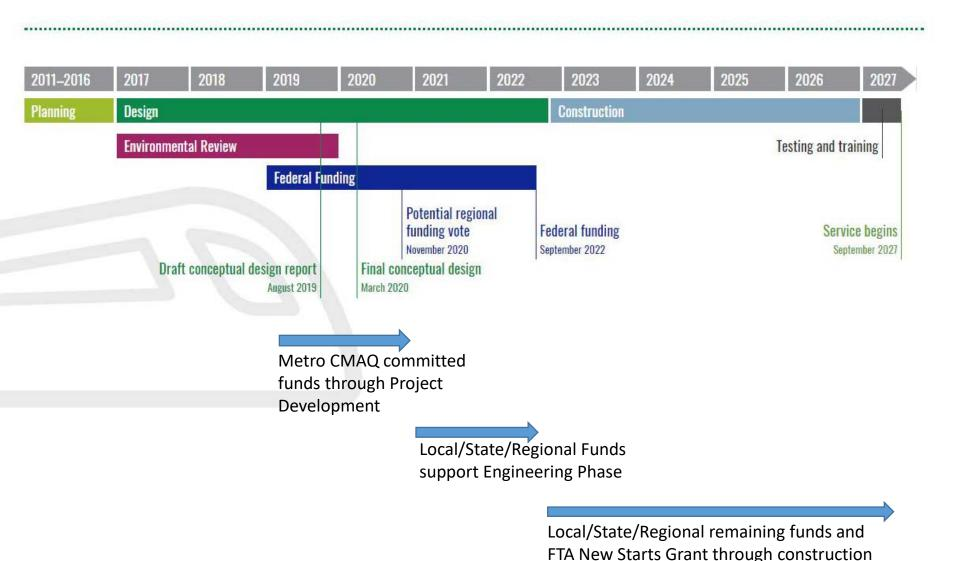


Image Source: Casey Braunger, Ankrom Moisan Architects



