





Aerial view of narrow traffic lanes with barge tow navigating under the bridge, circa 2015





## HOOD RIVER/WHITE SALMON INTERSTATE BRIDGE

View of barge navigating under the bridge lift span, circa 2016







## Narrow lanes exacerbate traffic back-ups during June 3, 2016 oil train derailment/freeway closure








2011 Painting project. The Port anticipates \$48M in maintenance and repairs over the next 15 years















## Various signs of the bridge being functionally obsolete for both vehicle and marine freight





