
HB 2463 A Exhibit

Below are examples of structures and debris that the Submerged Lands Enhancement Fund could be utilized to assist with.

Abandoned structure, Multnomah Channel




Abandoned piling field adjacent to Hayden Island



Debris cleanup, Siletz River Estuary (Photo courtesy of the Surfrider Foundation)



Abandoned docks from Coos Bay that washed ashore at Lighthouse Beach (Photo courtesy of the Surfrider Foundation)




Abandoned boats, Cleawox Lake (Photo courtesy of the Oregon State Marine Board)



Abandoned and derelict floathouse, Blind Slough (Photo courtesy of the Oregon State Marine Board)



Abandoned and derelict structure, Columbia River



Abandoned piling, Columbia River

