on

Oregon Senate District 2

Description of SB 401

"Designates certain rivers and creeks as scenic waterways.

Declares emergency, effective on passage."

Oregon Parks and Recreation
Department: Rules and Regulations
Scenic Waterways Program

- Oregon Parks and Recreation Department must be notified of certain activities proposed within a 1/4 mile of the bank of designated scenic waterways.
- Activities include cutting of trees, mining, construction of roads, railroads, utilities, buildings, or other structures.
- Activities may not be started until the written notification is approved, or until one year after the notice is accepted.

-http://www.oregon.gov/oprd/RULES/pages/waterways.aspx

Description of SB 401

Senate Bill 401 (SB 401) adds nearly 30 rivers and creeks to the Scenic Waterways program.

This bill has a significant impact on Southern Oregon. Of the additions nearly 70% of them are in Southern and South West Oregon.

There can be serious adverse effects on Southern Oregon employers and private land owners.

Description and Impact of SB 401 Why focus on Oregon Senate District 2?

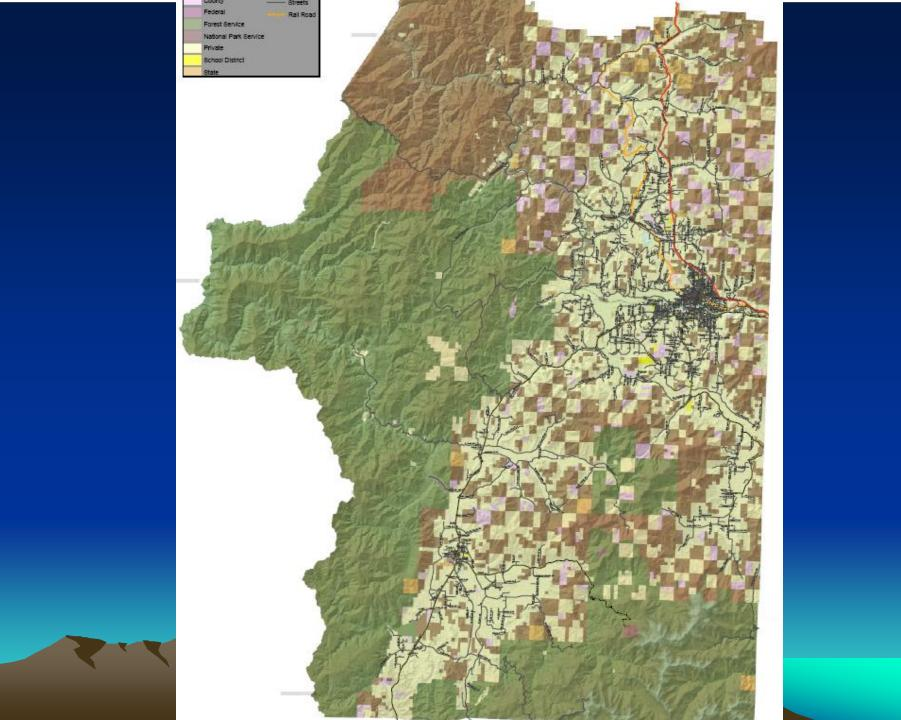
15 Rivers or Creeks in Josephine County are named in SB 401.

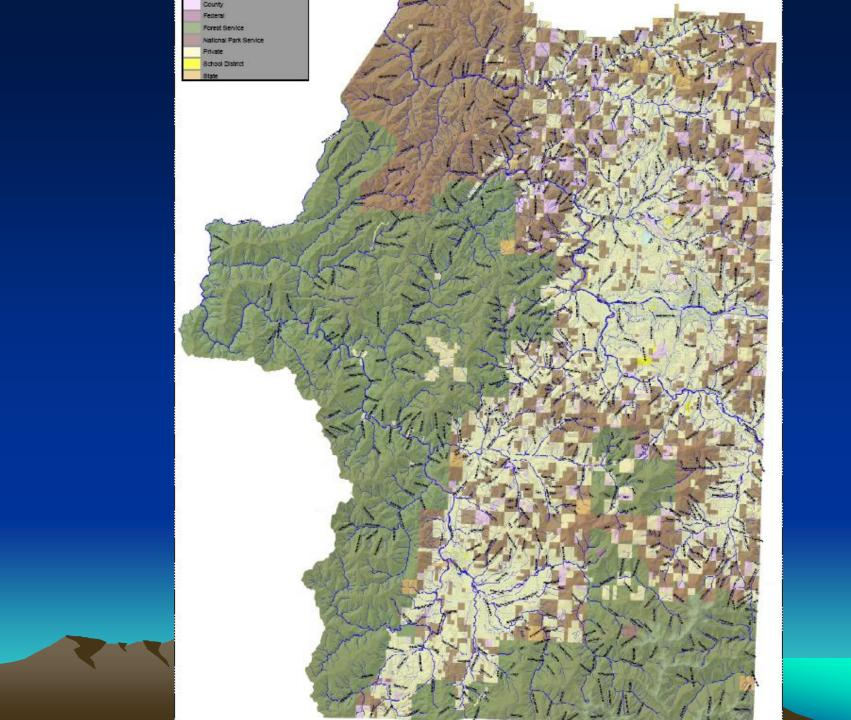
Over 50% of the Rivers and Creeks designated in SB 401 are in Josephine County.

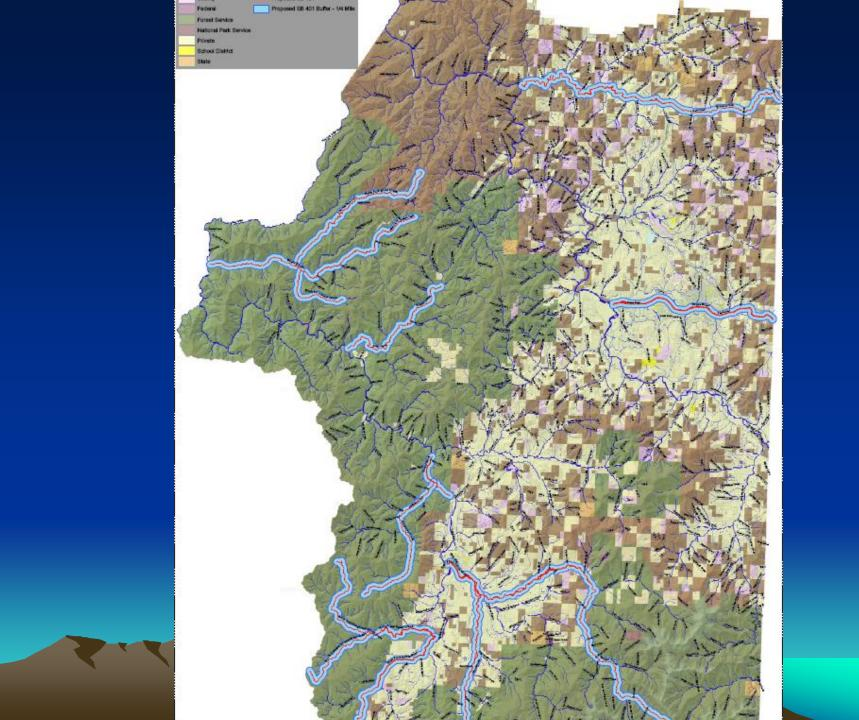
on Josephine County

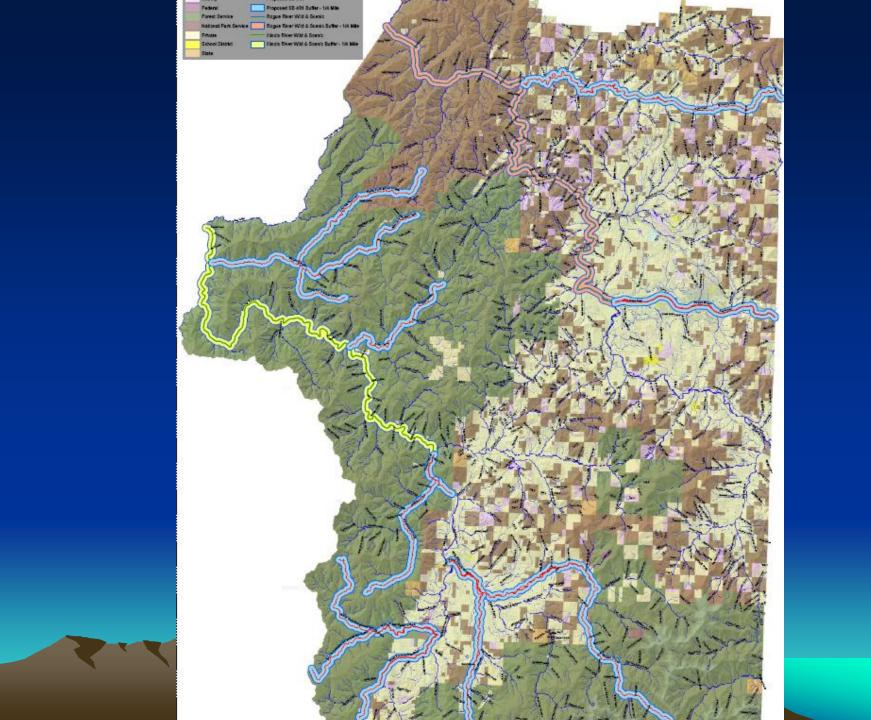
Land Ownership of Josephine County

- 72% Publically
 Owned Property
- 28% Privately
 Owned Property
- -1,035,327 Acres
 - 746,296 acres (72%) Public
 - 289,030 acres (28%) Private









on Josephine County

Rogue River	Approx.	12.50	Miles
Grave Creek	Approx.	23.00	Miles
North Fork Silver Creek	Approx.	12.50	Miles
Silver Creek	Approx.	17.50	Miles
South Fork Silver Creek	Approx.	5.50	Miles
Briggs Creek	Approx.	11.00	Miles
Josephine Creek	Approx.	11.50	Miles
Illinois River	Approx.	4.00	Miles
East Fork Illinois	Approx.	14.50	Miles
Sucker Creek	Approx.	24.00	Miles
South Fork Rough & Ready Creek	Approx.	7.00	Miles
Rough & Ready Creek	Approx.	6.00	Miles
North Fork Rough & Ready Creek	Approx.	8.00	Miles
West Fork Illinois River	Approx.	9.50	Miles

Approx. Total

166.5

Miles

on Josephine County

166 ½ Linear Miles of Rivers & Creeks.

83+ sq. miles of land placed within the "Scenic Easement"

83 ¼ sq. miles = 53,280 acres

83 ¼ sq. miles = City of Seattle

on Private Property in Josephine County

Linear Miles of River	166.5	Miles	
Number of Properties Affected	5,032	Tax lots	
Number of Private Properties Affected	4,759	Tax lots	
Number of Private Acres affected	23,942	Acres	
Real Market Value of Property Affected	\$1,235,166,151		

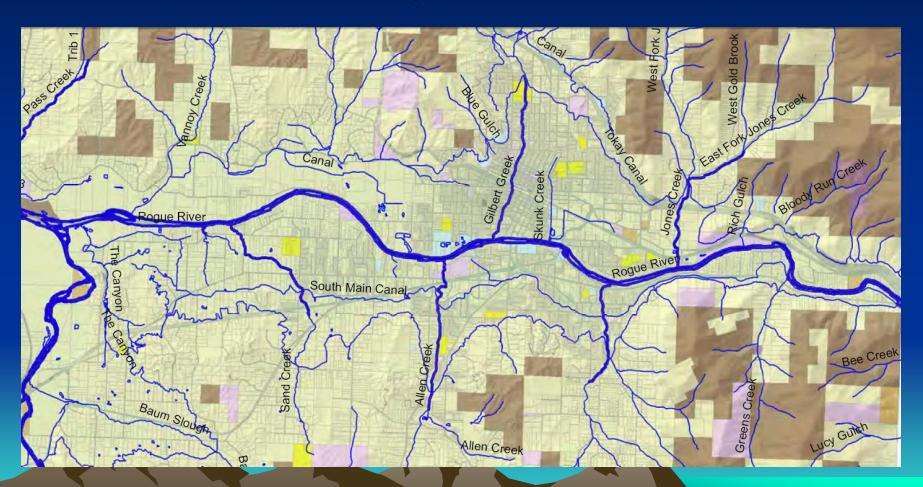
on Private Property in Jackson County

Linear Miles of River	~24	Miles	
Number of Properties Affected	2,208	Tax lots	
Number of Private Properties Affected	2,095	Tax lots	
Number of Private Acres affected	41,428	Acres	
Real Market Value of Property Affected	\$467,189,420		

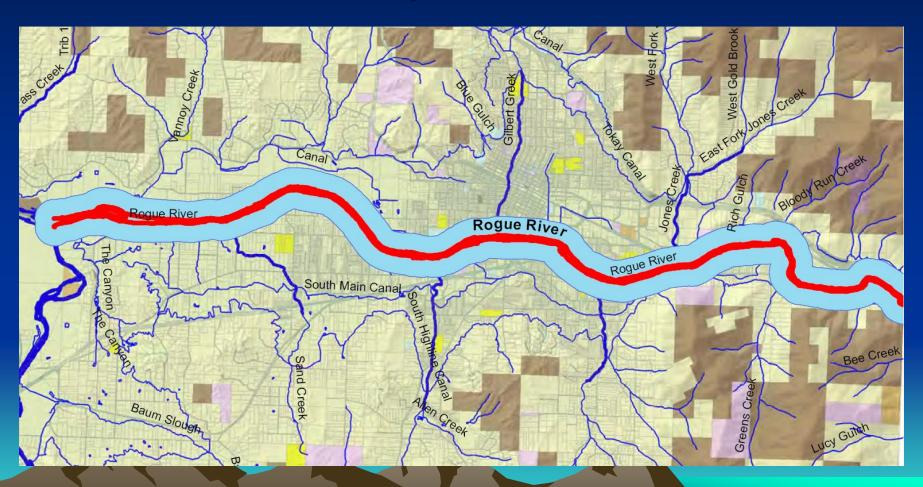
on Private Property in Jackson County



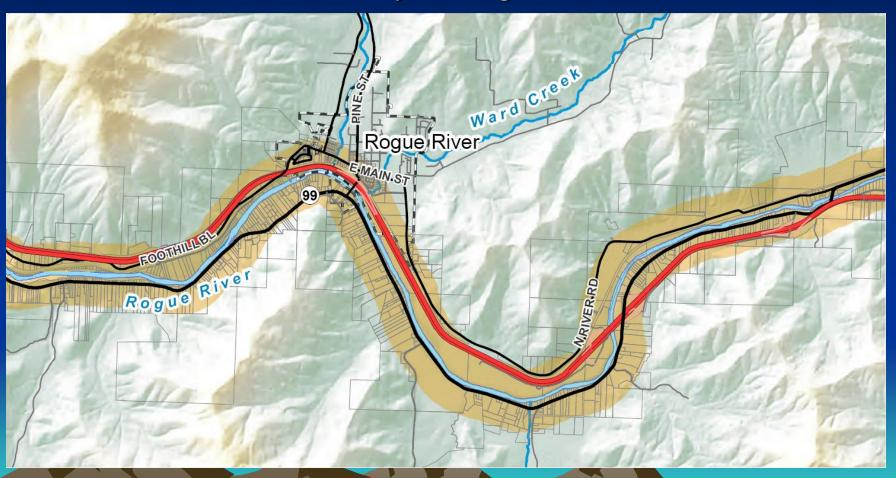
on Private Property in The City of Grants Pass



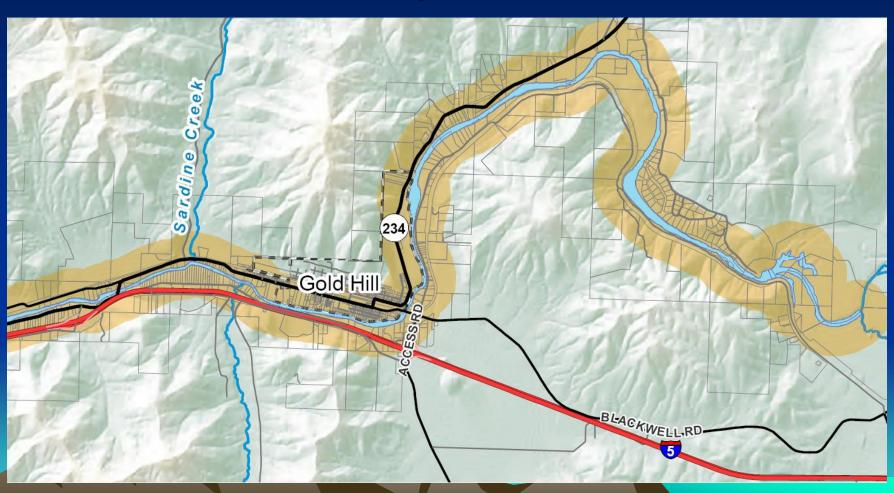
on Private Property in The City of Grants Pass



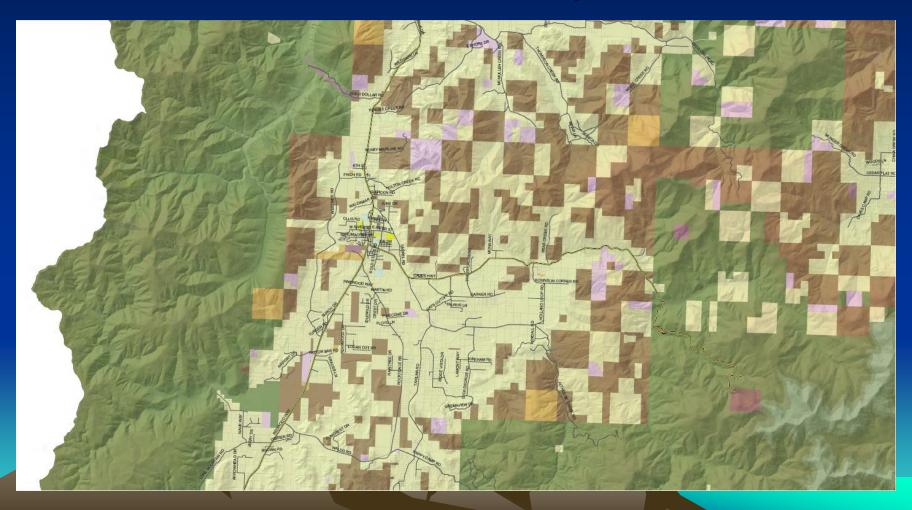
on Private Property in The City of Rogue River



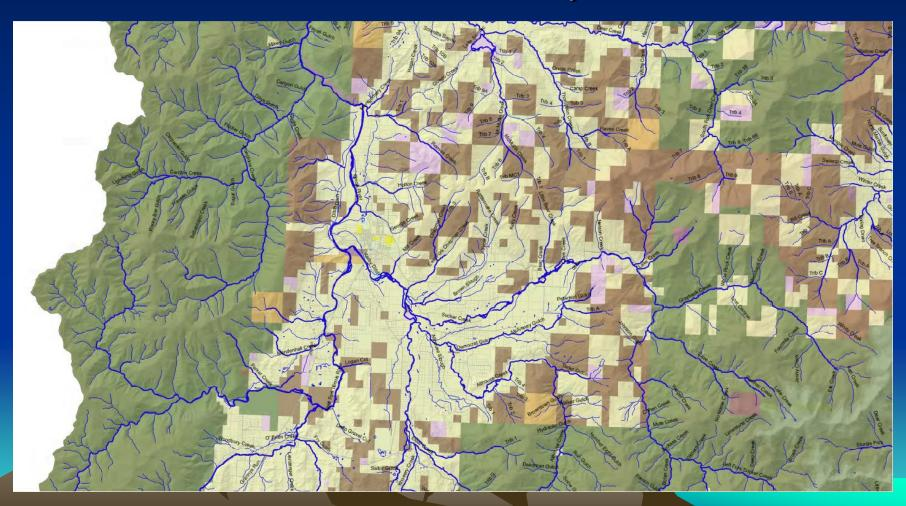
on Private Property in The City of Gold Hill



on Private Property in The Illinois Valley



on Private Property in The Illinois Valley



on Private Property in The Illinois Valley



